



Northland Power Inc. on behalf of Northland Power Solar Empire L.P. Toronto, Ontario

Natural Heritage Site Investigation Report

Empire Solar Project

H334844-0000-07-124-0270 Rev. 1 October 18, 2012

Disclaimer

This report has been prepared by or on behalf of Northland Power Inc. for submission to the Ontario Ministry of the Environment as part of the Renewable Energy Approval process. The content of this report is not intended for the use of, nor is it intended to be relied upon by, any other person. Neither Northland Power Inc. nor any of its directors, officers, employees, agents or consultants has any liability whatsoever for any loss, damage or injury suffered by any third party arising out of, or in connection with, their use of this report.



Project Report


October 18, 2012

Northland Power Inc. Empire Solar Project

Natural Heritage Site Investigation Report

Table of Contents

•	pendix A pendix B	Site Investigation Field Notes Natural Resource Solutions Inc. Wetland Evaluations	
6.		S	37
5.		ns	
	4.2.4	Animal Movement Corridors	
	4.2.3	Habitat of Species of Conservation Concern	
	4.2.2	Rare Vegetation Communities or Specialized Habitat for Wildlife	
	4.2.1	Habitats of Seasonal Concentrations of Animals	
	4.2 Wild	dlife Habitat	
	4.1 Wet	land Communities	17
4.	Results of	Site Investigation	17
	3.2.5	Site Investigations 11 Through 16	16
	3.2.4	Site Investigation 10	
	3.2.3	Site Investigation 9	14
	3.2.2	Site Investigation 8	
	3.2.1	Site Investigation 7	
	3.2 Wile	dlife Habitats	
	3.1.2	Hatch Site Investigation	
	3.1.1	NRSI Site Investigation	
	3.1 Wet	land Communities	11
3.	Site Invest	igation Methodology	11
2.	Summary	of Results of Records Review	11
	1.2 Legi	slative Requirements	3
		ect Description	
1.			•
1.	Introduction	on	`.





List of Tables

Table 2.1	Summary of Records Review Determinations	11
Table 3.1	Date, Start Time, Duration and Weather Conditions of Site Investigations 1 Through	6 12
Table 3.2	Dates, Times, Duration and Weather Conditions of Site Investigations 11 Through 1	6 16
Table 4.1	Wetland Communities on and within 120 m of the Project Location	17
Table 4.2	Wetland Vegetation Types on and within 120 m of the Project Location	19
Table 4.3	Vegetation Species	32
	List of Figures	
Figure 1.1	Project Location and Natural Heritage Features	5
Figure 1.2	Transmission line Project Location (Eastern Half) – Natural Heritage Features	7
Figure 1.3	Transmission line Project Location (Western Half) – Natural Heritage Features	9
Figure 4.1	Transmission line Project Location (Eastern Half) – Vegetation Communities	23
Figure 4.2	Transmission line Project Location (Western Half) – Vegetation Communities	25





1. Introduction

1.1 Project Description

Northland Power Solar Empire L.P. (hereinafter referred to as "Northland") is proposing to develop a Class 3 10-megawatt (MW) ground mounted solar photovoltaic (Solar PV) facility in the Town of Cochrane. This Project, known as the Empire Solar Project, is hereafter referred to as "Empire" or the "Project."

The Project location is comprised of two primary components. The first part of the Project is the location of the solar panels, including access roads, inverters, transformers, fencing, etc, and is hereafter referred to as the "solar panel Project location" The solar panel Project location approximately 122 hectares (ha) in size and located on Lots 17 and 18, Concession 7 of the Town of Cochrane. The solar panel Project location is situated on Glackmeyer Concession Road 7 (shown in Figure 1.1).

The second part of the Project is the approximately 20 km transmission line from the solar panel Project location to the connection point west of the Project location near Hunta, ON, as well as associated transition structure and switching station. This portion of the project is referred to as the transmission line Project location, with locations shown in Figures 1.2 and 1.3.

1.2 Legislative Requirements

Ontario Regulation (O. Reg.) 359/09 – Renewable Energy Approvals Under Part V.0.1 of the Act, (herein referred to as the REA Regulation) made under the Environmental Protection Act identifies the Renewable Energy Approval (REA) requirements for renewable energy projects in Ontario. Per Section 4 of the REA Regulation, ground-mounted solar facilities with a nameplate capacity greater than 10 kilowatts (kW) are classified as Class 3 solar facilities and require a REA.

Section 26 of the REA Regulation requires proponents of Class 3 solar projects to undertake a natural heritage site investigation for the purpose of determining

- whether the results of the analysis summarized in the (Natural Heritage Records Review) report prepared under Subsection 25(3) are correct or require correction, and identifying any required corrections
- whether any additional natural features exist, other than those that were identified in the [natural heritage records review] report prepared under Subsection 25(3)
- the boundaries, located within 120 m of the Project location, of any natural feature that was identified in the records review or the site investigation
- the distance from the project location to the boundaries determined under clause (c).

Natural features are defined in Section 1.1 of the REA Regulation to be all or part of

- a) an area of natural and scientific interest (ANSI) (earth science)
- b) an ANSI (life science)
- c) a coastal wetland







- d) a northern wetland
- e) a southern wetland
- f) a valleyland
- g) a wildlife habitat, or
- h) a woodland.

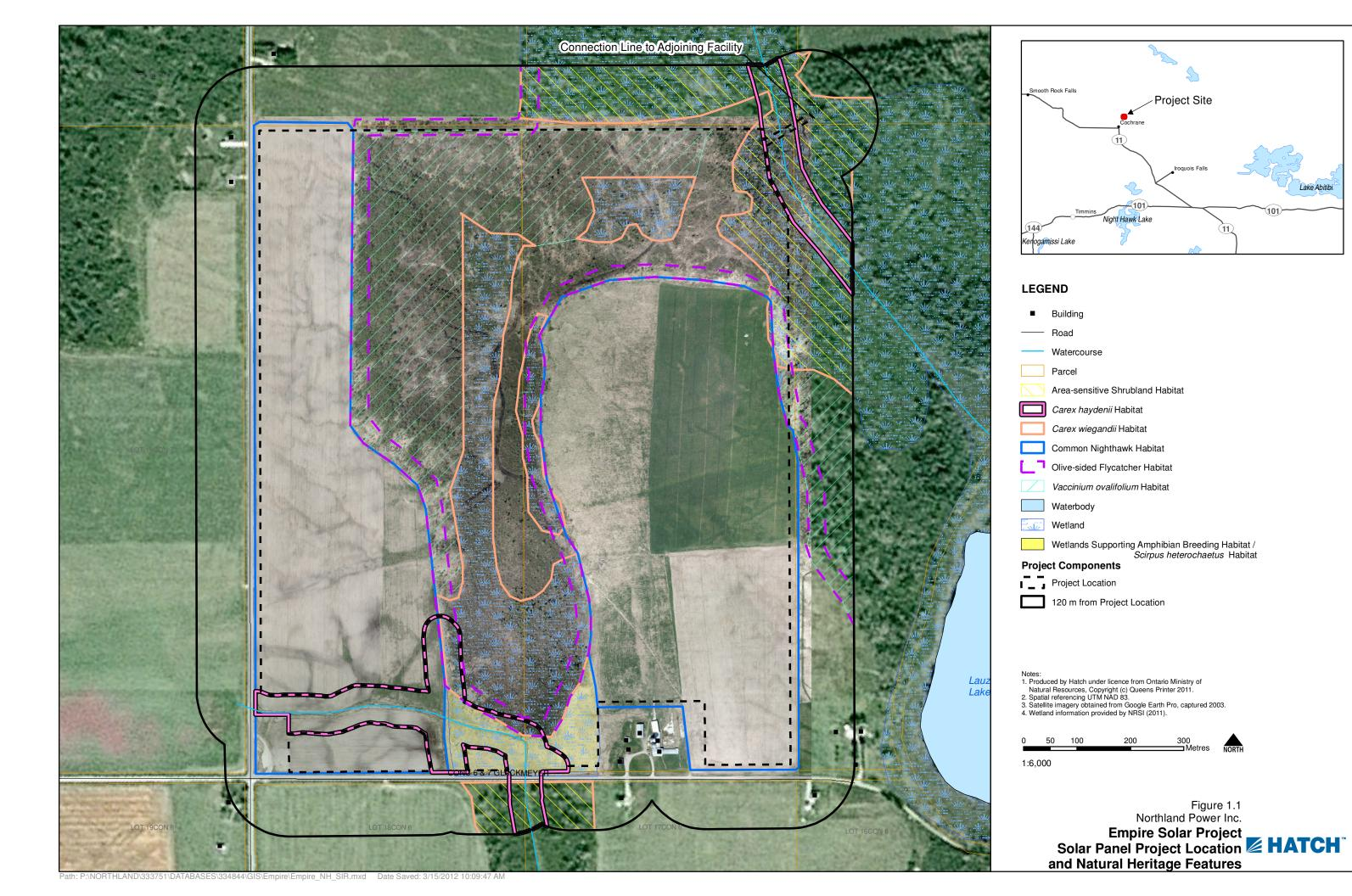
With respect to valleylands and woodlands, Section 1.1 of the REA Regulation identifies that these features are only found south and east of the Canadian Shield. As the Project location is north of the Canadian Shield, it is not possible for valleylands or woodlands to be located on or within 120 m of the Project location.

Subsection 3 of Section 26 of the REA Regulation requires the proponent to prepare a report setting out the following:

- 1. A summary of any corrections to the (Natural Heritage Records Review) report prepared under Subsection 25 (3) and the determinations made as a result of conducting the site investigations under Subsection (1).
- 2. Information relating to each natural feature identified in the records review and in the site investigations, including the type, attributes, composition and function of the feature.
- 3. A map showing
 - the boundaries mentioned in clause (1)(c)
 - the location and type of each natural feature identified in relation to the project location
 - the distance mentioned in clause (1)(d).
- 4. The dates and times of the beginning and completion of the site investigation.
- 5. The duration of the site investigation.
- 6. The weather conditions during the site investigation.
- 7. A summary of methods used to make observations for the purposes of the site investigation.
- 8. The name and qualifications of any person conducting the site investigation.
- 9. Field notes kept by the person conducting the site investigation.

This Natural Heritage Site Investigations Report has been prepared to meet these requirements.

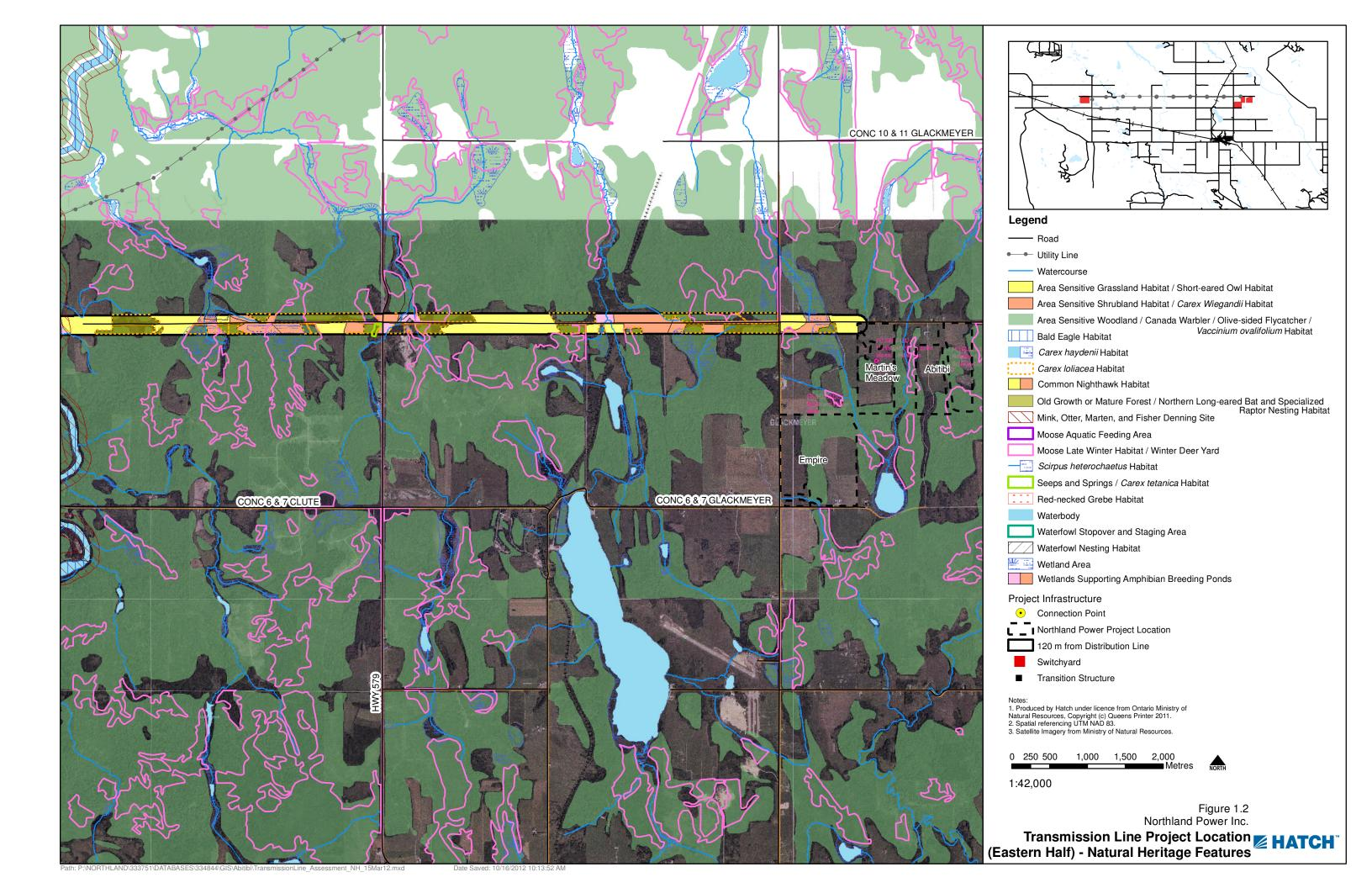






Back of Fig 1.1

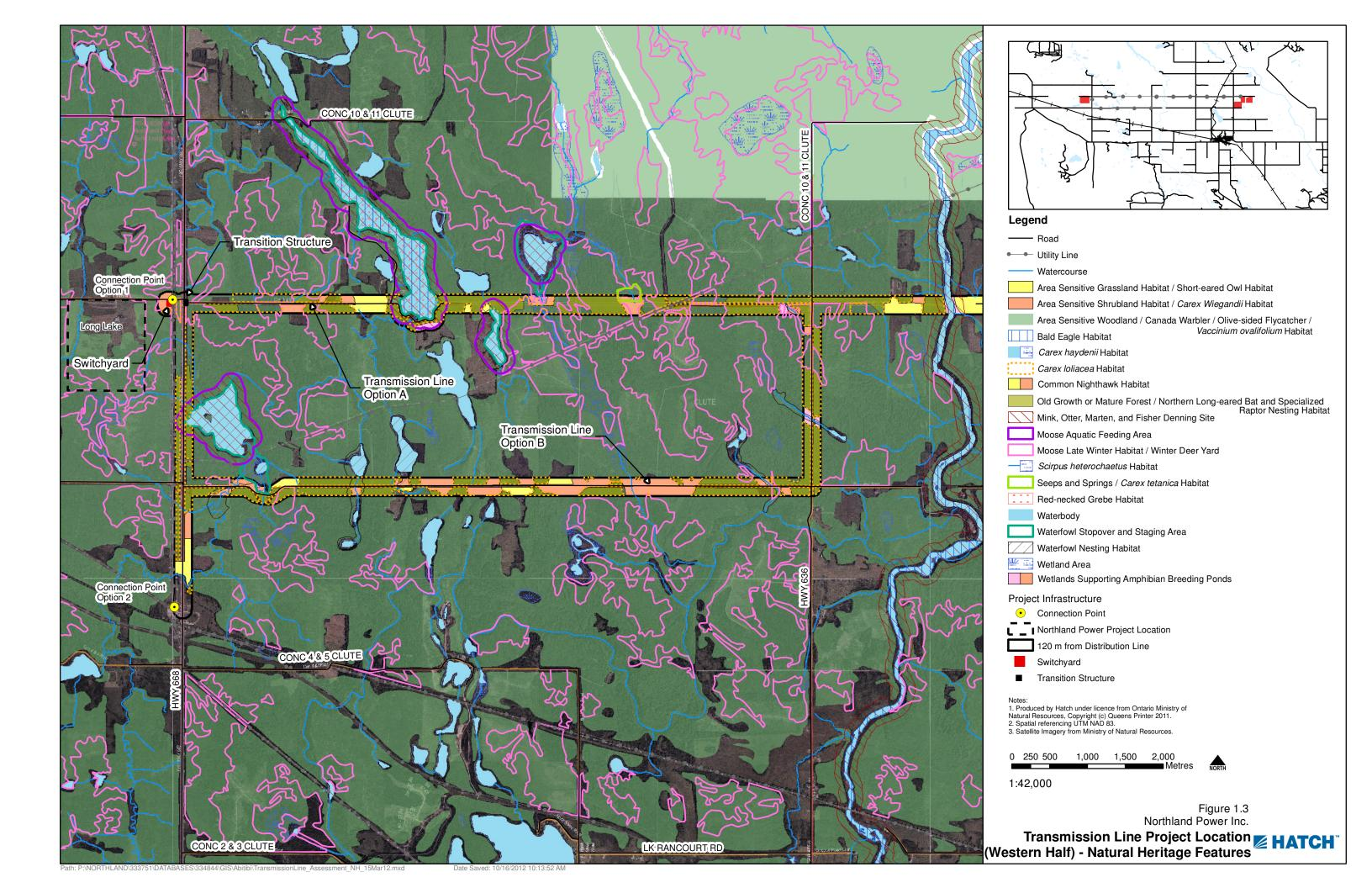






Back







back



2. Summary of Results of Records Review

Table 2.1 summarizes the results of the records review (Hatch Ltd., 2011).

Table 2.1 Summary of Records Review Determinations

Determination to be Made	Yes/No	Description
Is the Project in or within 120 m of a provincial park or conservation reserve?	No	The nearest such features are located more than 120 m away from the Project location (both solar panel and transmission line).
Is the Project in a natural feature?	Yes	There are wetland communities identified along the transmission line Project location. Though no confirmed wildlife habitats exist on the Project location (both solar panel and transmission line) within the records, there exists potential for habitat of species of conservation concern on the Project location (both solar panel and transmission line).
Is the Project within 50 m of an ANSI (earth science)?	No	The nearest earth science ANSI is located several kilometres from the Project location (both solar panel and transmission line).
Is the Project within 120 m of a natural feature that is not an ANSI (earth science)?	Yes	There are wetlands located within 120 m of the transmission line Project location. Though no confirmed wildlife habitats exist within 120 m of the Project location (both solar panel and transmission line) within the records, there exists potential for habitat of species of conservation concern on the Project location (both solar panel and transmission line).

3. Site Investigation Methodology

There are two natural features that were considered during the site investigation, wetlands and wildlife habitats. Methodologies re detection of these candidate significant features are identified below

3.1 Wetland Communities

Wetland communities were classified according to the Ontario Wetland Evaluation System (OWES) – Northern Manual. Wetland boundaries were delineated in accordance with the protocols outlined within the OWES – Northern Manual. Wetland site investigations were completed in 2011 by certified wetland evaluators from Natural Resources Solutions Inc. (NRSI) (on and within 120 m of







the solar panel project location and portions of the transmission line project location) and Hatch (on and within 120 m of the transmission line Project location). The Project location and lands within 120 m were surveyed in accordance with OWES Protocols. Surveys in November focused on identifying distinguishable boundaries between wooded wetlands, and shrub thicket or meadow marsh communities. Dates, start time, end times, duration, and weather conditions are provided below.

Field notes from this site investigations, as well as names and qualifications of persons conducting the site investigations, are included within Appendix B.

3.1.1 NRSI Site Investigation

3.1.1.1 Date, Times and Duration of Site Investigation

Date: June 22, 2011

Start Time: 0830End Time: 1300

Duration: 4.5 hours

3.1.1.2 Weather Conditions During Site Investigation

• Temperature: 8°C

Beaufort Wind: 3Cloud Cover: 65%

3.1.2 Hatch Site Investigation

All Hatch site investigations were completed by Martine Esraelian and Joe Viscek. Martine is a certified wetland evaluator, while Joe Viscek is an environmental technologist with experience in terrestrial and aquatic field studies in support of renewable energy projects throughout the province.

Table 3.1 Date, Start Time, Duration and Weather Conditions of Site Investigations 1 Through 6

	Site Investigation 1	Site Investigation 2	Site Investigation 3	Site Investigation 4	Site Investigation 5	Site Investigation 6
Date	29-09-2011	30-09-2011	01-10-2011	02-10-2011	10-11-2011	11-11-2011
Start Time	1300h	0900h	0900h	0900h	0800h	0800h
End Time	1 <i>7</i> 00h	1900h	1900h	1930h	1630h	1600h
Duration	4hrs	10hrs	10hr	10.5hrs	8.5hrs	8hrs
Temperature	19°C	15°C	5°C	16°C	1°C	-1°C
Beaufort Wind	1	1	1	1	3	2
Cloud Cover	100%	10%	40%	10%	100%	95%







3.2 Wildlife Habitats

Wildlife Habitats were searched for during several site investigations, discussed separately below.

3.2.1 Site Investigation 7

The purpose of this site investigation was to complete general characterization of the types of wildlife habitats available on and within 120 m of the solar panel Project location, including documentation of any wildlife species observed and vegetation communities.

All habitats on and within 120 m of the solar panel Project location were searched by the observers on foot as part of the survey. Areas beyond 120 m from the Project location were also considered for potential occurrences of wildlife habitats. Photographs of the site were taken. Any observations of wildlife, vegetation, or natural features were noted. Field notes from the Site Investigation are included in Appendix A.

3.2.1.1 Date, Time and Duration of Site Investigation

• Date: August 22, 2010

Start Time: 1300End Time: 1900

Duration: 6 hours

3.2.1.2 Weather Conditions During Site Investigation

• Temperature: 15°C

Beaufort Wind: 1 to 2

Cloud Cover: 100%

3.2.1.3 Name and Qualifications of Person Conducting Site Investigation

The site investigation was completed by Martine Esraelian.

Martine Esraelian, B.Sc. is an Environmental Scientist specializing in species at risk and terrestrial ecosystems. She has a B.Sc. from Trent University where she specialized in Conservation Biology and Ecological Management and an Ecosystem Management Technician diploma from Sir Sandford Fleming College. During her time at Trent University, she completed a 1-yr internship with the Ministry of Natural Resources (MNR) which involved developing a genetic-based protocol for the extraction of DNA from unknown turtle eggshells to assist with species identification. The project entailed extensive molecular genetics research and intensive lab work to develop a protocol able to supplement existing conservation management practices.

She offers expertise across the full breadth of the field from environmental assessments and technical analysis of environmental data to conservation management, corporate and government consulting, and community outreach. Martine has liaised with all levels of government, the community, and a portfolio of clients that includes consulting firms, planners, and high-profile developers. She has both technical and hands-on experience conducting site investigations (terrestrial and aquatic), evaluations of significance, environmental and agricultural impact studies, constraint analyses, water quality and soil assessments, species at risk, wildlife management and fisheries studies to meet regulatory requirements.







Martine has a wide range of field experience related to terrestrial and aquatic ecosystems and species at risk. She has conducted reptile and amphibian surveys, small-mammal trapping, benthic invertebrate monitoring and fisheries inventories (seine netting and electrofishing). She has conducted detailed natural areas inventories which involve species identification of flora and fauna, vegetation community mapping, identifying rare vegetation communities and significant wildlife habitats.

Martine has project management and fieldwork experience for a number of species at risk monitoring projects. Some of the species she has been involved with include: fowler's toad, eastern massasauga rattlesnake, eastern ratsnake, queensnake, eastern ribbonsnake, milksnake, blanding's turtle, map turtle, spotted turtle, snapping turtle, Jefferson salamander, northern dusky and mountain alleghany dusky salamander, butternut, flowering dogwood, swamp rose mallow and spoon-leaved moss.

Martine is a certified Butternut Health Assessor and also holds a certificate in the Ecological Land Classification (ELC) system.

3.2.2 Site Investigation 8

The purpose of this site investigation was to continue general characterization of the types of wildlife habitats available on and within 120 m of the solar panel Project location, including documentation of any wildlife species observed and vegetation communities.

All habitats on and within 120 m of the solar panel Project location were searched by the observers on foot as part of the survey. Photographs of the site were taken. Any observations of wildlife, vegetation, or natural features were noted. Field notes from the Site Investigation are included within Appendix A.

3.2.2.1 Date, Time and Duration of Site Investigation

• Date: August 23, 2010

• Start Time: 0900

End Time: 1500

Duration: 6 hours

3.2.2.2 Weather Conditions During Site Investigation

Temperature: 24°C

• Beaufort Wind: 2

Cloud Cover: 0%

3.2.2.3 Name and Qualifications of Person Conducting Site Investigation

The site investigation was completed by Martine Esraelian. Her qualifications are provided in Section 3.2.1.3.

3.2.3 Site Investigation 9

The purpose of this site investigation was to complete a survey for reptile hibernacula during the peak of reptile emergence, and to search for evidence of raptor nesting occurring on or within 120 m of the solar panel Project location.







Reptile hibernacula were searched for by completing transect surveys across the Project location and lands within 120 m. Transects were spaced 50 m apart within the agricultural lands, and 20 m apart within woodland communities. Non-swamp wetland habitats were not searched for hibernacula given the low probability of occurrence.

Raptor nesting locations were searched for by traversing through the woodland communities, searching for stick nests prior to leaf out. Where stick nests were observed, the locations were GPSed, and the nest observed for activity in order to determine if the nesting location was active.

Copies of the field notes from this site investigation are provided within Appendix A.

3.2.3.1 Date, Times and Duration of Site Investigation

Date: May 18, 2011

• Start Time: 1100

• End Time: 1330

Duration: 2.5 hours

3.2.3.2 Weather Conditions During Site Investigation

• Temperature: 15°C

Cloud Cover: Partly cloudy

3.2.3.3 Name and Qualifications of Person Conducting Site Investigation

This site investigation was completed by Levi Snook and Norm Bolton. Their qualifications are provided below.

Levi Snook is an Environmental Scientist with experience conducting environmental assessments on proposed hydroelectric, wind, and solar energy sites. He has diplomas in environmental science from Sir Sandford Fleming College and a degree in biology from Trent University. He has expertise in terrestrial assessments in support of Natural Heritage studies that include conducting Ecological Land Classifications, as well as wildlife inventories, including amphibian and reptile surveys.

Norm Bolton is a Fish and Wildlife Technologist with 5 years experience of multidisciplinary contracts with the Bancroft District MNR and as a Hatch contract staff specializing in a variety of fish and wildlife technical studies. Norm has extensive knowledge of aquatic systems with lead roles in the Ontario broadscale monitoring programs, spawning assessments, aquatic inventory and wetland evaluations. He is also well versed in wildlife and terrestrial studies acting as forestry compliance technician, wildlife technician, marsh monitoring program participant and an assistant instructor to the Ontario Fur Harvester Management Course.

3.2.4 Site Investigation 10

The purpose of this site investigation was to complete vegetation community classification and mapping using the Forest Ecosystem Classification for Northeastern Ontario (FEC) on and within 120 m of the solar panel Project location where appropriate.

This site investigation was completed by Natural Resource Solutions Inc.(NRSI). Field notes from the Site Investigation, and name and qualifications of the observer is provided in Appendix B.







3.2.4.1 Date, Times and Duration of Site Investigation

• Date: June 22, 2011

Start Time: 0830End Time: 1300

• Duration: 4.5 hours

3.2.4.2 Weather Conditions During Site Investigation

• Temperature: 8°C

Beaufort Wind: 3Cloud Cover: 65%

3.2.5 Site Investigations 11 Through 16

The purpose of these site investigations was to confirm vegetation community classifications on and within 120 m of the transmission line Project location, including documentation of any wildlife species observed and vegetation communities. Prior to these surveys, a map of the vegetation communities was prepared through interpretation of satellite imagery as well as background records obtained from the Ministry of Natural Resources, Cochrane District. Boundaries of the communities along the roadside associated with the Project location were then confirmed through visual observation. Site investigations in November 2011 focused on boundaries of woodland communities and associated overstorey tree composition.

Site Investigations 11 through 16 were completed by Martine Esraelian and Joe Viscek. Martine is trained in the use of Ecological Land Classification, and has participated in several vegetation community surveys within northeastern Ontario. Joe Viscek is an environmental technologist with experience in terrestrial and aquatic field studies in support of renewable energy projects throughout the province.

Table 3.2 Dates, Times, Duration and Weather Conditions of Site Investigations 11 Through 16

	Site Investigation 11	Site Investigation 12	Site Investigation 13	Site Investigation 14	Site Investigation 15	Site Investigation 16
Date	29-09-2011	30-09-2011	01-10-2011	02-10-2011	10-11-2011	11-11-2011
Start Time	1300h	0900h	0900h	0900h	0800h	0800h
End Time	1 <i>7</i> 00h	1900h	1900h	1930h	1630h	1600h
Duration	4hrs	10hrs	10hr	10.5hrs	8.5hrs	8hrs
Temperature	19°C	15°C	5°C	16°C	1°C	-1°C
Beaufort Wind	1	1	1	1	3	2
Cloud Cover	100%	10%	40%	10%	100%	95%



4. Results of Site Investigation

4.1 Wetland Communities

There were several wetland communities identified during the site investigations on and within 120 m of the Project location, many of which were previously unidentified during the records review stage. These communities are identified within Table 4.1. Wetland vegetation type descriptions are identified within Table 4.2.

Table 4.1 Wetland Communities on and within 120 m of the Project Location

		Identified	
Wetland		During Records	Corrections to Records Review,
ID	Description of Community	Review?	and Rationale for Correction
	Project Location		
WET-005	See Figure 1 in Appendix B for wetland vegetation communities within wetland. Table 4.2 provides further description of the vegetation communities.	Yes (portions of the wetland)	Portions of this wetland community were identified during the Records Review, however several other wetland communities that are part of this wetland were not identified in the Records Review.
WET-008	See Figure 1 in Appendix B for wetland vegetation communities within wetland. Table 4.2 provides further description of the vegetation communities.	No	The identification of this wetland represents a change to the records review
WET-009	See Figure 1 in Appendix B for wetland vegetation communities within wetland. Table 4.2 provides further description of the vegetation communities.	No	The identification of this wetland represents a change to the records review
WET-010	See Figure 1 in Appendix B for wetland vegetation communities within wetland. Table 4.2 provides further description of the vegetation communities.	No	The identification of this wetland represents a change to the records review
Transmissio	n line Project Location		
WET-006	See Figure 1 in Appendix B for wetland vegetation communities within wetland. Table 4.2 provides further description of the vegetation communities.	No	The identification of this wetland represents a change to the records review
Wetland Catch Basin 2	See Figure 1.2 for wetland vegetation communities within wetland. Table 4.2 provides further description of the vegetation communities.	Yes (portions of the wetland)	Portions of this wetland community were identified during the Records Review, however several other wetland communities that are part of this wetland were not identified in the Records Review.



Wetland ID	Description of Community	Identified During Records Review?	Corrections to Records Review, and Rationale for Correction
Wetland Catch Basin 3	See Figure 1.2 for wetland vegetation communities within wetland. Table 4.2 provides further description of the vegetation communities.	Yes (portions of the wetland)	Portions of this wetland community were identified during the Records Review, however several other wetland communities that are part of this wetland were not identified in the Records Review.
Wetland Catch Basin 4	See Figure 1.2 for wetland vegetation communities within wetland. Table 4.2 provides further description of the vegetation communities.	Yes (portions of the wetland)	Portions of this wetland community were identified during the Records Review, however several other wetland communities that are part of this wetland were not identified in the Records Review.
Wetland Catch Basin 5	See Figure 1.2 for wetland vegetation communities within wetland. Table 4.2 provides further description of the vegetation communities.	No	This wetland community was not previously identified, and therefore this represents a correction to the Records Review.
Wetland Catch Basin 6	See Figure 1.2 for wetland vegetation communities within wetland. Table 4.2 provides further description of the vegetation communities.	Yes (portions of the wetland)	Portions of this wetland community were identified during the Records Review, however several other wetland communities that are part of this wetland were not identified in the Records Review.
Wetland Catch Basin 7	See Figure 1.2 for wetland vegetation communities within wetland. Table 4.2 provides further description of the vegetation communities.	Yes (portions of the wetland)	Portions of this wetland community were identified during the Records Review, however several other wetland communities that are part of this wetland were not identified in the Records Review.
Wetland Catch Basin 8	See Figure 1.2 for wetland vegetation communities within wetland. Table 4.2 provides further description of the vegetation communities.	Yes (portions of the wetland)	Portions of this wetland community were identified during the Records Review, however several other wetland communities that are part of this wetland were not identified in the Records Review.



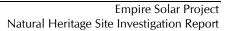




 Table 4.2
 Wetland Vegetation Types on and within 120 m of the Project Location

Wetland ID	Description of Community (see Appendix II of Appendix B for further community description)	Identified During Records Review?	Corrections to Records Review, and Rationale for Correction
tsS _{7,18}	Tall shrub swamp dominated by speckled alder and red osier dogwood	No	This wetland community was not previously identified, and therefore this represents a correction to the Records Review
tsS ₄₃₋₄₆	Tall shrub swamp dominated by speckled alder and Bebb's willow	No	This wetland community was not previously identified, and therefore this represents a correction to the Records Review
tsS ₄₈	Tall shrub swamp dominated by speckled alder, Bebb's willow, shining willow and alder-leaved buckthorn	No	This wetland community was not previously identified, and therefore this represents a correction to the Records Review
reM ₁₄	Common cattail robust emergents marsh	No	This wetland community was not previously identified, and therefore this represents a correction to the Records Review
neM ₄₂	Reed canary grass emergents marsh	No	This wetland community was not previously identified, and therefore this represents a correction to the Records Review
tsS46	Speckled Alder/Bebb's willow tall shrub swamp	No	This wetland community was not previously identified, and therefore this represents a correction to the Records Review
Transmiss	ion line Project Location		
tsS	Tall shrub swamps, typically containing speckled alder, red osier dogwood, and willow species	Yes (portions of these wetland)	Portions of these wetland communities were identified during the Records Review, however several other pockets of this wetland community that are part of this wetland were not identified in the Records Review.
cS	Coniferous swamp, predominantly dominated by black spruce and larch.	Yes (portions of these wetlands)	Portions of these wetland communities were identified during the Records Review, however several other



Wetland ID	Description of Community (see Appendix II of Appendix B for further community description)	Identified During Records Review?	Corrections to Records Review, and Rationale for Correction
			pockets of this wetland community that are part of this wetland were not identified in the Records Review.
gcM	Graminoid marshlands, typically dominated by a variety of grasses and sedges	Yes (portions of these wetland)	Portions of these wetland communities were identified during the Records Review, however several other pockets of this wetland community that are part of this wetland were not identified in the Records Review.

4.2 Wildlife Habitat

The Significant Wildlife Habitat Technical Guide (SWHTG) (MNR, 2000) identifies four main types of wildlife habitat that can be classified as significant:

- habitat for seasonal concentrations of animals
- rare or specialized habitats for wildlife
- habitat for species of conservation concern
- wildlife movement corridors.

Many of these wildlife habitats relate to the vegetation communities found in the area. Wetland vegetation communities have been previously described within Section 4.1. Upland vegetation community identified on or within 120 m of the Project location included the following:

- Agricultural lands consisting of pasturelands/hayfields, or recently ploughed lands (for archaeological surveys.
- ES1 Coniferous stands dominated by black spruce and jack pine.
- ES6 Mixedwood stands of trembling aspen and black or white spruce.
- ES7 Hardwood stands of trembling aspen and white birch.
- ES9 Coniferous stands dominated by black or white spruce.
- ES10 Hardwood dominated mixedwood stands of trembling aspen, black spruce and balsam poplar.
- ES11 Black spruce stands on organic soil.







- ES12 Black spruce and larch stands on organic soil.
- ES13 Black spruce and larch or white cedar stands on organic soil.

Appendix B provides methodology and results of upland vegetation community assessments on and within 120 m of the solar panel Project location, while Figures 4.1 and 4.2 show the results of the upland vegetation community assessments on and within 120 m of the transmission line Project location.

Each of these types of wildlife habitat is considered further below and how they were considered during the site investigation is described.

4.2.1 Habitats of Seasonal Concentrations of Animals

There are many different kinds of seasonal concentration areas identified within the SWHTG. Of these several were not considered during the site investigation, and are provided below:

- Shorebird/landbird migratory stopover areas Shorebird migratory stopover areas are found
 along the shorelines of the Great Lakes and James Bay, while landbird stopover areas are found
 along the shorelines of the Great Lakes and contain a variety of habitat types from open fields to
 large woodlands. As the Project location is located more than 120 m away from these areas, this
 habitat type cannot occur on the Project location.
- Wild Turkey winter range The Project is located more than 120 m from the range of Wild Turkey within the province.
- Migratory butterfly stopover areas These habitats are found within 5 km of the Great Lakes; as
 the Project area is located outside of this zone, such habitat features are not found.
- Bullfrog concentration areas The Project is located more than 120 m from the range of Bullfrogs within the province.
- Raptor wintering areas As the majority of raptor species that forage in open country winter in
 areas well south of the Project location, this habitat type is determined to have no potential for
 occurrence on or within 120 m of the Project location.

Those that were considered during the site investigations, and the discussion of their potential occurrence on the Project location, are discussed below by type of Project location:

- Solar Panel Project Location
 - Winter deer yards/Moose late winter habitat Winter deer yards/moose late winter habitat are sheltered areas where these species congregate during the winter months. As these species are not adept at moving through deep snow, a key component of these habitats is a core area predominantly composed of coniferous trees with a 60% canopy cover. Habitat of this type was considered during the site investigation in relation to the wooded areas present on and within 120 m of the Project location. Suitable coniferous habitat was not identified on or within 120 m of the solar panel Project location.
 - Colonial bird nesting sites Colonial bird nesting sites are locations where colonial species, such as herons, gulls, terns, and swallows traditionally nest in colonies of varying size. No heronries were observed during area searches of lands on and within 120 m of the Project

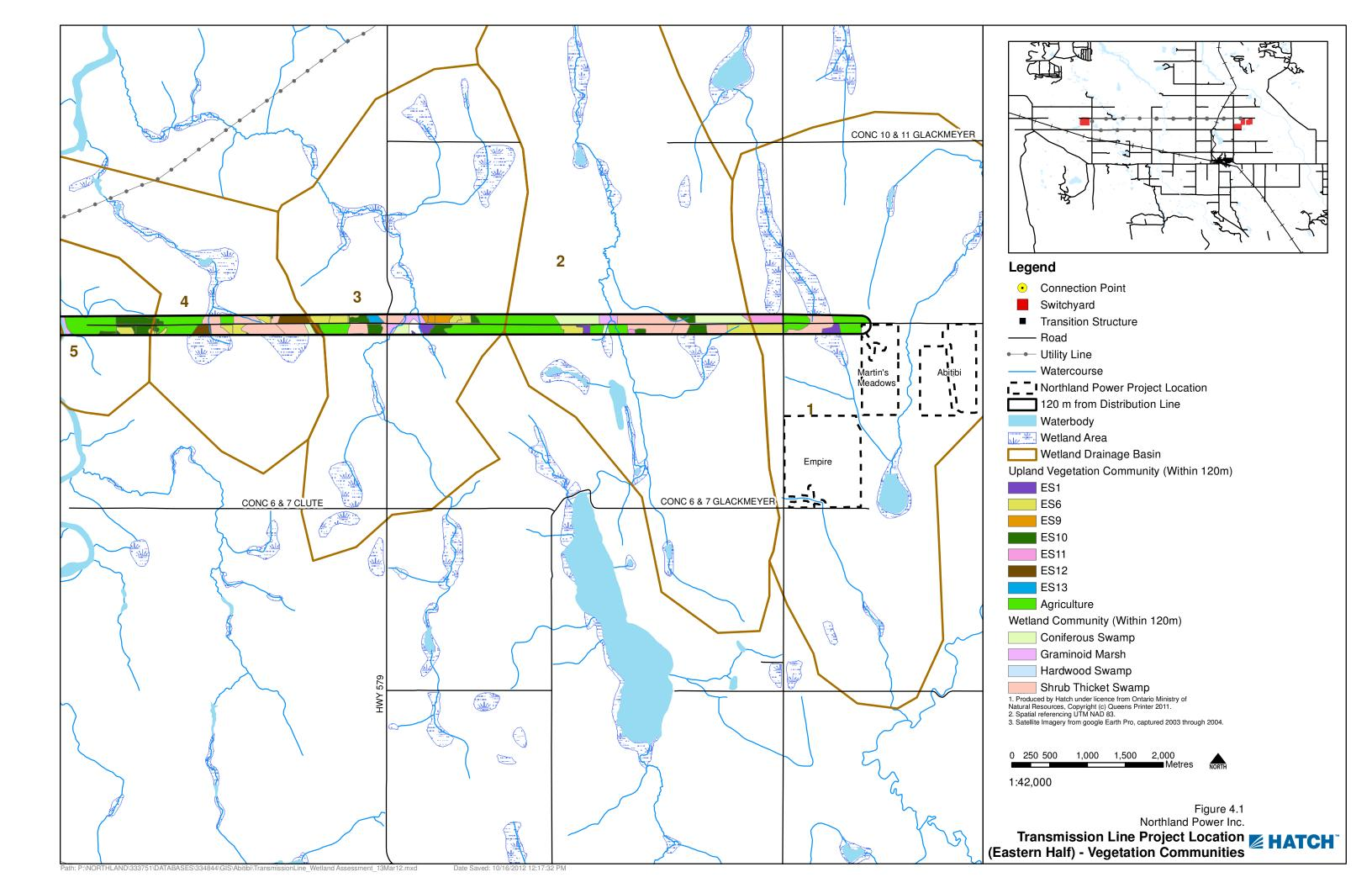




location. No colonial nesting species, such as terns or herons, were observed during surveys of the wetland communities in suitable times of year for detection. No suitable gull or tern colony locations (islands or peninsulas) were noted on or within 120 m during area searches along the waterbodies. Potential swallow colonial breeding locations such as eroding banks, sandy hills, pits, steep slopes, rock faces or piles were not recorded during area searches on or within 120 m of the Project location.

- Waterfowl stopover and staging areas Waterfowl traditionally congregate in larger wetlands and clusters of small wetlands located close to one another during spring and fall migration. Though there are wetland communities present within 120 m of the Project location, none of these wetland communities contain open water areas capable of supporting waterfowl stopover and staging areas. Therefore, this habitat type is not found on or within 120 m of the Project location.
- Waterfowl nesting Waterfowl nesting sites can consist of relatively large, undisturbed upland areas with abundant ponds and wetlands, while other species nest within tree cavities in swamps or on the shorelines of waterbodies. Neither suitable upland areas adjacent to open waters, nor swamplands containing cavity trees, were identified on or within 120 m of the solar panel Project location during the site investigation. Therefore, candidate significant waterfowl nesting habitat is not found on or within 120 m of the Project location.
- Turkey Vulture summer roosting areas The Project location is at the extreme northern end of the Turkey Vulture breeding range. No rocky cliff ledges or large dead snags with whitewashing indicative of Turkey Vulture summer roosting areas were identified during the site investigations. Further, no Turkey Vultures were recorded during the site visits. Therefore, suitable habitat was not identified on the Project location.
- Reptile hibernacula Reptile hibernacula are commonly found in animal burrows and rock crevices. No candidate reptile hibernacula features, or snakes, were identified during transects of the Project location during the spring emergence period, which indicates that these features are not found on or within 120 m of the Project location.
- Bat hibernacula Bat hibernacula are found in caves, abandoned mines, areas with karst topography and deep rock crevices. These features were not identified during the site investigation. Further, there are no records of abandoned mines from on or within 120 m of the Project location.
- Transmission line Project Location
 - Winter deer yards/Moose late winter habitat Suitable habitat for winter deer yards/moose late winter habitat may be found within the conifer dominated woodland communities located within 120 m of the transmission line Project location (i.e., corresponding with Ecosites 1, 9, 11, 12, and 13).

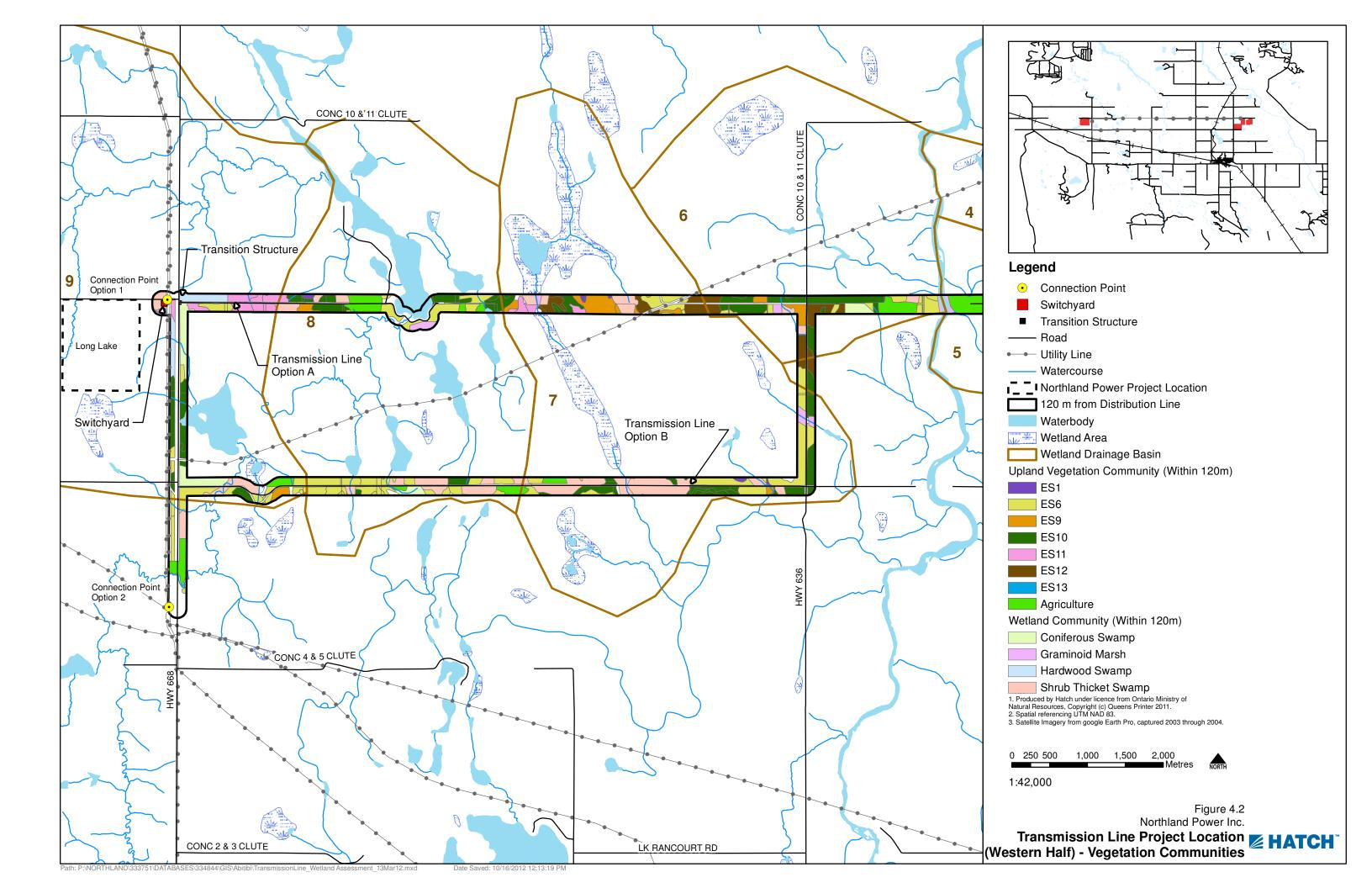






Blank back







Blank back





- Colonial bird nesting sites Colonial bird nesting sites are locations where colonial species, such as herons, gulls, terns, and swallows traditionally nest in colonies of varying size. No heronries are known to occur, or were observed during area searches of lands on and within 120 m of the Project location. No colonial nesting species, such as terns or herons, were observed during surveys of the wetland communities, and none of the marshlands was determined to provide suitable habitat for colonial nesting terns. No suitable gull or tern colony locations (islands or peninsulas) were noted on or within 120 m of the Project location at the major waterbodies (such as the Frederickhouse River and Kennedy Lake). Similarly, there were no potential swallow colonial breeding locations (such as eroding banks or steep rock faces) identified on or within 120 m of the Project location.
- Waterfowl stopover and staging areas Waterfowl traditionally congregate in larger wetlands and clusters of small wetlands located close to one another during spring and fall migration. As was noted during the Records Review, waterfowl staging areas are identified in association with Kennedy Lakes located within 120 m of the Project location. Further, there are several wetland complexes and waterbodies within 120 m of the Project location that may also provide waterfowl stopover and staging areas. These locations are shown in Figures 1.2 and 1.3.
- Waterfowl nesting Waterfowl nesting sites can consist of relatively large, undisturbed upland areas with abundant ponds and wetlands, while other species nest within tree cavities in swamps or on the shorelines of water bodies. Suitable candidate habitat was identified in association with areas of upland agricultural habitat in proximity to watercourses or wetlands, as well as around the shorelines of various waterbodies present within 120 m of the Project location.
- Turkey Vulture summer roosting areas The Project location is at the extreme northern end of the Turkey Vulture breeding range. No rocky cliff ledges or groups of large dead snags with white-washing indicative of Turkey Vulture summer roosting areas were identified during the site investigations. Further, no Turkey Vultures were recorded during the site visits. Therefore, suitable habitat was not identified on the Project location.
- Reptile hibernacula Reptile hibernacula are commonly found in animal burrows and rock crevices. No candidate reptile hibernacula feature is known to occur or was identified during the site investigations. Based on the regional landscape, i.e. relatively uncommon bedrock exposures at the surface, it is expected that these features are highly uncommon and are not expected to be found on or within 120 m of the Project location.
- Bat hibernacula –Bat hibernacula are found in caves, abandoned mines, areas with karst topography and deep rock crevices. These features were not identified during the site investigation and are not expected to be found on or within 120 m of the Project location.

Therefore, of the seasonal concentration areas considered during the site investigation, the following, which were identified on or within 120 m of the transmission line project location, will be carried forward to the evaluation of significance:







- winter deer yards/moose late winter habitat
- waterfowl stopover and staging areas
- waterfowl nesting sites

4.2.2 Rare Vegetation Communities or Specialized Habitat for Wildlife

Rare vegetation communities include alvars, tall-grass prairies, savannahs, rare forest types, talus slopes, rock barrens, sand barrens and Great Lakes dunes. Vegetation communities observed during the site investigations are shown in Figure 1.1; none of these communities are considered to be rare vegetation communities.

Specialized wildlife habitats include

- areas that support species that have highly specific habitat requirements
- areas with high species and community diversity
- areas that provide habitat that greatly enhances species survival.

There are many habitat types that may meet these definitions; those that were considered during the site investigations as they had the potential to be present in the area, and the discussion of their potential occurrence on the Project location, are addressed below:

- Solar Panel Project Location
 - Habitat for area-sensitive species Though woodland communities are present on the Project location, they either do not contain interior forest habitat (i.e., are less than 200 m wide) or are too small (i.e., <10 ha) to provide area-sensitive woodland habitats. Similarly, though marshland habitat was identified, the nature of the marshland (reed canary grass with limited open water) and small size (< 5 ha), indicate that it would not provide suitable habitat for area-sensitive species. Suitable habitat for area-sensitive shrubland species is found on and within 120 m of the northeastern corner of the Project location. Therefore, Therefore, habitats for these species will be considered during the evaluation of significance. Attributes and boundaries of these habitats have been previously described within Sections 4.1 and 4.2.</p>
 - Moose calving areas/mineral licks These sites are identified by the MNR or may be known
 to local landowners. Neither moose calving areas nor mineral licks were identified by the
 MNR during the Records Review, and consultation with the public on the Project has not
 identified any such features on or within 120 m of the Project location.
 - Moose aquatic feeding areas Moose aquatic feeding areas consist of areas with abundant coverage of aquatic plants and adjacent woodland stands. Such habitat is not found on or within 120 m of the solar panel Project location.
 - Old-growth or mature forest stands These communities are associated with upland forest areas. There were limited abundances of upland forests present on or within 120 m of the Project location. None of these communities met the characteristics of old-growth or mature forest stands (i.e., older, undisturbed forests). Therefore, this habitat type is not found on or within 120 m of the Project location.







- Forest providing a high diversity of habitats As the woodland communities on and within 120 m of the Project location essentially consists of one vegetation type (upland mixedwood), this habitat does not meet the definition of a candidate forest providing a high diversity of habitats.
- Foraging areas with abundant mast Though active bear presence was observed on and within 120 m of the Project location, bear activity within this region is common. Berry-producing shrubs and mountain ash trees were recorded during the site investigation, however, no large patches of these species were recorded. As a result, this specialized habitat is not found on or within 120 m of the Project location.
- Woodlands supporting amphibian-breeding ponds Amphibian-breeding ponds were not found within the woodlands located on or within 120 m of the Project location during the site investigation.
- Wetlands supporting amphibian breeding habitat Suitable habitat may be found in association with the marshland community found on and within 120 m of the southern portion of the Project location.
- Turtle-nesting habitat The Project is located north of the range of turtle occurrence within the Province, and therefore there is no potential for this habitat type to occur.
- Mink, Otter, Marten, and Fisher denning sites Denning sites for these members of the weasel family were not recorded on or within 120 m of the Project location during site investigations. Further, MNR has not identified feeding and denning sites for these species during the records review stage. Therefore, this habitat type is not found on or within 120 m of the Project location.
- Specialized raptor-nesting habitat No stick nests were observed during area transects of lands on and within 120 m of the Project location completed in association with Site Investigation 8. Further, no raptors were recorded on or within 120 m of the Project location during any of the site investigations. Therefore, this habitat type is not found on or within 120 m of the Project location.
- Highly diverse areas Highly diverse areas are commonly associated with the deciduous forest region of Ontario, the Frontenac Axis, and portions of the Canadian Shield underlain by carbonate bedrock (MNR 2000). These features are not found on or within 120 m of the Project location, and therefore this habitat type does not occur in this area.
- Cliffs and caves These features were not identified on or within 120 m of the Project location during the site investigations.
- Seeps and springs These features were not identified on or within 120 m of the Project location during the site investigations.
- Transmission line Project Location
 - Moose calving areas/mineral Licks These sites are identified by the MNR or may be known to local landowners. Neither moose calving areas nor mineral licks were identified by the







MNR during the Records Review, and consultation with the public on the Project has not identified any such features on or within 120 m of the Project location.

- Moose aquatic feeding areas Moose aquatic feeding areas consist of areas with abundant coverage of aquatic plants and adjacent woodland stands. Based on these habitat characteristics, such habitat is found within associated with the following water body/wetland complexes, and associated woodlands within 120 m: Kennedy Lake, Little Cannon Lake, Lower Deception Lake and Prior Lake.
- Old-growth or mature forest stands These communities are associated with upland forest areas. Areas of upland forest are considered to be candidate old-growth or mature forest stands.
- Foraging areas with abundant mast No candidate significant mast producing areas were identified during the site investigation (i.e. shrublands of berry-producing shrubs or areas dominated by mountain-ash trees).
- Woodlands supporting amphibian-breeding ponds Amphibian-breeding ponds may be found within the woodlands located within 120 m of the transmission line Project location.
 As a result, these areas within 120 m of the Project location are considered to be candidate significant woodlands supporting amphibian breeding ponds.
- Wetlands supporting amphibian breeding habitat Wetland communities containing open water were identified during the site investigations within 120 m of the transmission line Project location. Therefore, this meets the habitat requirement for wetlands supporting amphibian breeding habitat.
- Turtle-nesting habitat The Project is located north of the range of turtle occurrence within the Province, and therefore there is no potential for this habitat type to occur.
- Mink, Otter, Marten, and Fisher denning sites MNR has not identified feeding and denning sites for these species during the records review stage, and none were identified during consultation with the public. Based on habitat characteristics of relatively undisturbed shorelines and wetlands with closed canopy forest, candidate habitat may be found around the Frederickhouse River, Kennedy Lake, Little Cannon Lake, Lower Deception Lake, and Prior Lake.
- Specialized raptor-nesting habitat Suitable raptor nesting habitat may be found within the
 woodland communities on and within 120 m of the Project location. Given the need for
 mature trees to provide nesting structure, candidate significant raptor nesting habitat has
 been determined to be present within those areas previously identified and candidate
 significant old growth or mature forest.
- Highly diverse areas Highly diverse areas are commonly associated with the deciduous forest region of Ontario, the Frontenac Axis, and portions of the Canadian Shield underlain by carbonate bedrock (MNR 2000). These features are not found on or within 120 m of the Project location, and therefore this habitat type does not occur in this area.







- Cliffs and caves These features were not identified on or within 120 m of the Project location.
- Seeps and springs Candidate locations of seeps and springs were identified through use of topographical mapping and aerial photographs to identify small streams and headwater areas within 120 m of the Project location. The locations are identified as having a high potential for seeps and springs, and are therefore considered to be candidate significant seeps and springs.

As a result, the only candidate significant specialized wildlife habitats on or within 120 m of the solar panel Project location is habitat for area-sensitive species. In addition, the following candidate significant specialized wildlife habitats were identified on or within 120 m of the transmission line Project location:

- habitat for area-sensitive species
- moose aquatic feeding areas
- old growth or mature forest stands
- woodlands supporting amphibian breeding habitat
- · wetlands supporting amphibian breeding habitat
- mink, otter, marten and fisher denning sites
- specialized raptor nesting habitat
- seeps and springs.

4.2.3 Habitat of Species of Conservation Concern

Species of conservation concern that were considered during the site investigation include the following.

4.2.3.1 Solar Panel Project Location

4.2.3.1.1 Mammals

- Northern Long-eared Bat There were no mines or caves identified during the site investigation.
 Further, there were no hollow trees identified, or trees with loose bark that may serve as maternity colonies. Therefore, suitable habitat was not identified on or within 120 m of the Project location.
- Rock Vole Suitable rocky areas capable of providing habitat were not identified on or within 120 m of the Project location.

4.2.3.1.2 Birds

Red-necked Grebe (*Podiceps grisegena*) – Suitable habitat, permanent freshwater lakes with a
fringe of aquatic emergent vegetation, protected marshy areas or bays in larger lakes, or marshes
impoundments or sewage lagoons with more than 4 ha of open water, were not recorded on or
within 120 m of the Project location.








- Black Tern (Chlidonias niger) Suitable habitat for Black Tern, large cattail marshes, marshy
 edges of waterbodies, wet open fens or meadows, were not recorded on or within 120 m of the
 Project location.
- Short-eared Owl (*Asio flammeus*) There was limited availability of suitable habitat on or within 120 m of the Project location, as the Project location consisted primarily of ploughed fields at the time of Site Investigation 10. Portions of meadow on the Project location were considered to be too small/narrow to support short-eared owls. Larger patches of hayfield/meadow are located south of the Project location, however portions within 120 m of the Project location would not provide suitable habitat given proximity to the roadway.
- Common Nighthawk (*Chordeiles minor*) Suitable habitat for Common Nighthawk was found on the ploughed fields on and within 120 m of the Project location. Therefore, candidate significant habitat for Common Nighthawk is found on and within 120 m of the Project location.
- Canada Warbler (*Wilsonia canadensis*) Suitable habitat for Canada Warbler (coniferous swamplands) is not present on or within 120 m of the Project location.
- Bald Eagle (*Haliaeetus leucocephalus*) Suitable habitat (i.e. large waterbodies) are not found on or within 120 m of the Project location.
- Olive-sided Flycatcher (*Contopus cooperi*) Suitable habitat for Olive-sided Flycatcher may be found on or within 120 m of the Project location associated with the forest edges.

4.2.3.1.3 Vegetation

Vegetation species are addressed within Table 4.3 below.

Table 4.3 Vegetation Species

Scientific Name	Common Name	Habitat	Habitat Occurrence on or within 120 m of	
			Solar Panel Project	Transmission line
			Location	Project Location
Moehringia	Large-leaved	rocky ledges, open	Suitable habitat is	Suitable habitat is
macrophylla	Sandwort	rocky woodlands	not found on or	not found on or
		and talus slopes	within 120 m of the	within 120 m of the
			Project location	Project location
Carex haydenii	Long-scaled	open and shaded	Suitable habitat	Suitable habitat
	Tussock Sedge	wet habitats	may be found in	may be found in
			association with the	association with the
			waterbodies within	waterbodies and
			120 m of the	wetlands within
			Project location	120 m of the
				Project location
Carex Ioliacea	Sedge	bogs, muskegs and	Suitable habitat is	Suitable habitat
		black spruce forests	not found on or	may be found
			within 120 m of the	within the black
			Project location	spruce forests
				within 120 m of the
				Project location
Carex tetanica	Common Stiff	moist grassland,	Suitable habitat is	Suitable habitat
	Sedge	sandy shores and	not found on or	may be found in
		ditches, prairies,	within 120 m of the	association with the
		seepages	Project location	seepage areas





Scientific Name	Common Name	Habitat		urrence on or
				120 m of
			Solar Panel Project Location	Transmission line Project Location
Carex wiegandii	Wiegand's Sedge	black spruce bogs and alder swamps	Suitable habitat is found within the alder swamps present on and within 120 m of the	Suitable habitat is found within the alder swamps within 120 m of the Project location.
Scirpus clintonii	Clinton's Bulrush	shorelines, rock crevices in north	Project location. Suitable habitat is not found on or within 120 m of the Project location	Suitable habitat is not found on or within 120 m of the Project location
Scirpus heterochaetus	Slender Bulrush	marshes and shores	Suitable habitat is not found on or within 120 m of the Project location	Suitable habitat may be found within the marshlands or shoreline within 120 m of the Project location
Gymnocarpium robertianum	Limestone Oak Fern	ledges and slopes in calcareous rock; occasionally in sphagnum mats in cedar swamps	Suitable habitat is not found on or within 120 m of the Project location	Suitable habitat is not found on or within 120 m of the Project location
Woodsia alpina	Northern Woodsia	moist, cool, often shaded crevices in calcareous cliffs	Suitable habitat is not found on or within 120 m of the Project location	Suitable habitat is not found on or within 120 m of the Project location
Woodsia glabella	Smooth Woodsia	shaded, calcareous rock crevices	Suitable habitat is not found on or within 120 m of the Project location	Suitable habitat is not found on or within 120 m of the Project location
Vaccinium membranaceum	Mountain Bilberry	moist, mature white birch, balsam fir, white cedar forests on shallow, acid soils	Suitable habitat is not found on or within 120 m of the Project location	Suitable habitat is not found on or within 120 m of the Project location
Vaccinium ovalifolium	Blue Bilberry	mixed woods	Suitable habitat may be found within the woodlands on and within 120 m of the Project location	Suitable habitat may be found within the woodlands within 120 m of the Project location
Oxytropis viscida var. hudsonica	Locoweed	beach ridges and floodplains	Suitable habitat is not found on or within 120 m of the Project location	Suitable habitat is not found on or within 120 m of the Project location
Diphasiastrum sabinifolium	Ground-fir	sandy woods and meadows	Suitable habitat is not found on or within 120 m of the Project location	Suitable habitat is not found on or within 120 m of the Project location
Listera auriculata	Auricled Twayblade	moist, shaded sandy soil	Suitable habitat is not found on or within 120 m of the Project location	Suitable habitat is not found on or within 120 m of the Project location



Scientific Name	Common Name	Habitat	Habitat Occurrence on or within 120 m of	
			Solar Panel Project Location	Transmission line Project Location
Malaxis paludosa	Bog Adder's-mouth	sphagnum bogs and muskegs	Suitable habitat is not found on or within 120 m of the Project location	Suitable habitat is not found on or within 120 m of the Project location
Panicum leibergii var. baldwinii	Baldwin's Panic Grass	dry to mesic prairies, sandy fields and sandy or rocky openings in oak forest; open, rocky riverbanks in northern Ontario	Suitable habitat is not found on or within 120 m of the Project location	Suitable habitat is not found on or within 120 m of the Project location


4.2.3.2 Transmission line Project Location:

4.2.3.2.1 Mammals

- Northern Long-eared Bat There are no mines or caves known to occur on or within 120 m of
 the transmission line Project location. Suitable areas of hollow trees may be found within the
 woodland communities previously identified as candidate old growth or mature forest stands
 located within 120 m of the transmission line Project location. Therefore suitable habitat may be
 found within 120 m of the transmission line Project location.
- Rock Vole Based on the regional landscape, i.e. relatively uncommon bedrock exposures at the surface, it is expected that suitable habitat for Rock Vole is highly uncommon and is not expected to be found on or within 120 m of the Project location.

4.2.3.2.2 Birds

- Red-necked Grebe (*Podiceps grisegena*) Suitable habitat, permanent freshwater lakes with a
 fringe of aquatic emergent vegetation, protected marshy areas or bays in larger lakes, or marshes
 impoundments or sewage lagoons with more than 4 ha of open water, were identified in
 association with Lower Deception Lake and Syndicate Lake within 120 m of the Project location.
- Black Tern (Chlidonias niger) Suitable habitat for Black Tern, large cattail marshes, marshy
 edges of waterbodies, wet open fens or meadows, were not recorded on or within 120 m of the
 Project location.
- Short-eared Owl (*Asio flammeus*) Habitat for Short-eared Owl may be found within the agricultural grasslands within 120 m of the transmission line Project location.
- Common Nighthawk (Chordeiles minor) Suitable habitat for Common Nighthawk may be found on the agricultural fields, pits, and recently harvested forests within 120 m of the transmission line Project location.
- Canada Warbler (*Wilsonia canadensis*) Suitable habitat for Canada Warbler is in association with the woodland communities located within 120 m of the transmission line Project location.







- Bald Eagle (*Haliaeetus leucocephalus*) Suitable habitat may be found in association with the larger waterbodies located within 120 m of the transmission line Project location, specifically the Frederickhouse River, Lower Deception Lake and Syndicate Lake.
- Olive-sided Flycatcher (*Contopus cooperi*) Suitable habitat for Olive-sided Flycatcher may be found on or within 120 m of the Project location associated with the forest edges.

4.2.3.2.3 Vegetation

Vegetation species are addressed within Table 4.3.

4.2.4 Animal Movement Corridors

The SWHTG (MNR, 2000) defines animal movement corridors as "elongated, naturally vegetated parts of the landscape used by animals to move from one habitat to another". Animal movement corridors were considered during the site investigation.

Solar Panel Project Location

Given that the woodland communities on and within 120 m of the Project location are part of a very large forest community that would provide for diffuse wildlife movement, there are no candidate animal movement corridors identified in association with these features.

There are no major watercourses identified on or within 120 m of the Project location and therefore no potential movement corridors associated with these features.

Transmission line Project Location

Given that the majority of woodland communities within 120 m of the Project location are part of larger woodland networks, these areas are not considered to provide candidate animal movement corridors. Therefore, candidate animal movement corridors are restricted to those associated with watercourses within 120 m of the Project location.

5. Conclusions

Based on the results of the site investigation identified above, several corrections to the records review were identified, as described in Tables 4.1 and 4.2. There are several features that will require an Evaluation of Significance:

- Solar Panel Project Location
 - Wetlands
 - Habitat for area-sensitive species
 - Wetlands supporting amphibian breeding habitat
 - Habitat for species of conservation concern, including
 - Common Nighthawk Habitat
 - Olive-sided Flycatcher Habitat
 - Vaccinium ovalifolium habitat
 - Carex wiegandii habitat







- Carex haydenii habitat
- Scirpus heteorchaetus habitat
- Transmission line Project Location
 - Wetlands
 - Generalized Characterized Candidate Significant Wildlife Habitat
 - Seasonal Concentration Areas
 - Winter deer yards/moose late winter habitat
 - o Waterfowl stopover and staging areas
 - o Waterfowl nesting sites
 - Specialized Wildlife Habitats
 - o Area-sensitive woodland/shrubland/grassland habitats
 - o Moose aquatic feeding areas
 - o Old growth or mature forest stands
 - o Woodlands supporting amphibian breeding habitat
 - o Wetlands supporting amphibian breeding habitat
 - o Mink, otter, marten and fisher denning sites
 - Specialized raptor nesting habitat
 - o Seeps and springs
 - Habitat for Species of Conservation Concern
 - o Northern Long-eared Bat
 - o Red-necked Grebe
 - o Short-eared Owl
 - o Common Nighthawk
 - o Canada Warbler
 - o Bald Eagle
 - o Olive-Sided Flycatcher
 - o Vaccinium ovalifolium
 - o Scirpus heterochaetus
 - o Carex wiegandii
 - o Carex tetanica







- Carex Ioliacea
- o Carex haydenii
- Animal Movement Corridors associated with several waterbodies within 120 m of the Project location.

6. References

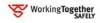
Hatch Ltd. 2011. Empire Solar Project – Natural Heritage Records Review Report. Prepared for Northland Power Inc. on Behalf of Northland Power Solar Empire L.P.

McKenney, D., M. Oldham, J. Bogart, and B. Mackey. 2007. Amphibians and Reptiles of Ontario. Natural Resources Canada. Available on-line at http://cfs.nrcan.gc.ca/subsite/glfc-amphibians. Accessed December 2, 2010; Last Updated November 30, 2007.

Ministry of Natural Resources (MNR). 2010. Ontario Biodiversity Explorer. Available on-line at https://www.biodiversityexplorer.mnr.gov.on.ca/nhicWEB/mainSubmit.do.

MNR. 2000. Significant Wildlife Habitat Technical Guide. Fish and Wildlife Branch, Wildlife Section and Science Development and Transfer Branch, Southcentral Sciences Section.

Ontario Partners in Flight. 2005. Ontario Landbird Conservation Plan: Lower Great Lakes/St. Lawrence Plain (North American Bird Conservation Region 13), *Priorities, Objectives and Recommended Actions*. Environment Canada/Ministry of Natural Resources.





Appendix A

Site Investigation Field Notes

No... Page 40 Date. E c² along the southwest partner 1.8 ha city The Ł 4 V

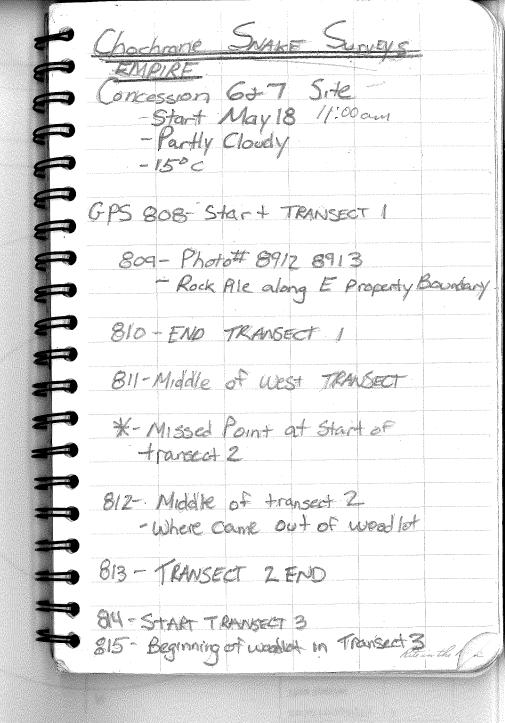
 \bigcirc No..... No..... Date......Page 41 Date,.... danola Ours tor Ym Lete on 160 COUNTL Mosur was led mapo Willewip . converte

No.... No..... Date.....Page.... Date..... wide ny in-stream vegeta Jussty e 19955

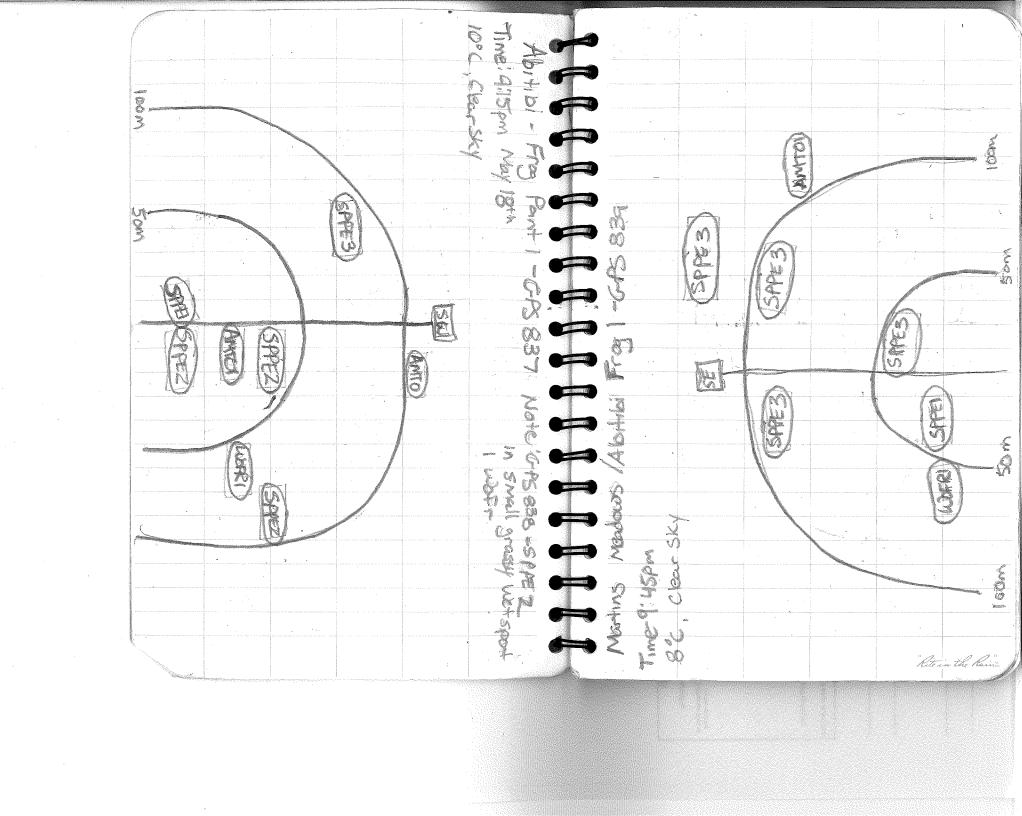
5a No A tal Date 4. Le her Page 141 The converts are colvanized stel The watercourse changes as it moves through over the The verstation with in the waterperce becomes dense with scolor D. lavel cattant A Ra and to whom the opport within drain becomes less steep along the F watercourse There is no along the northern the sather els 15 pulmer ant - Southern partien stone cone 600 the 1 Sedyeo with an tele course brago have cattall reduces senselveed, willows, cut's worker Alex

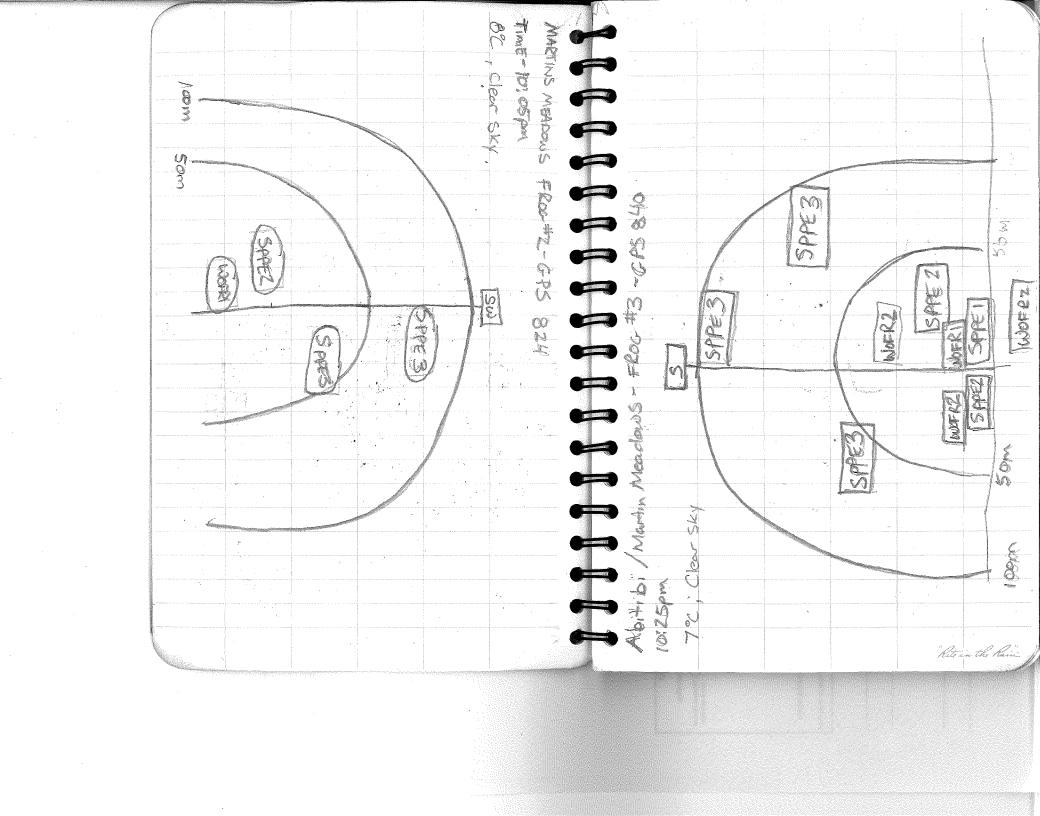
No. Whidet owner No..... Page 47.... Date: Page 46 Date. no be 10 be14 (field) ? - local 10415 aco ougue foil Diamace Reative rest on the willow 50 alon, eat side oil O & price

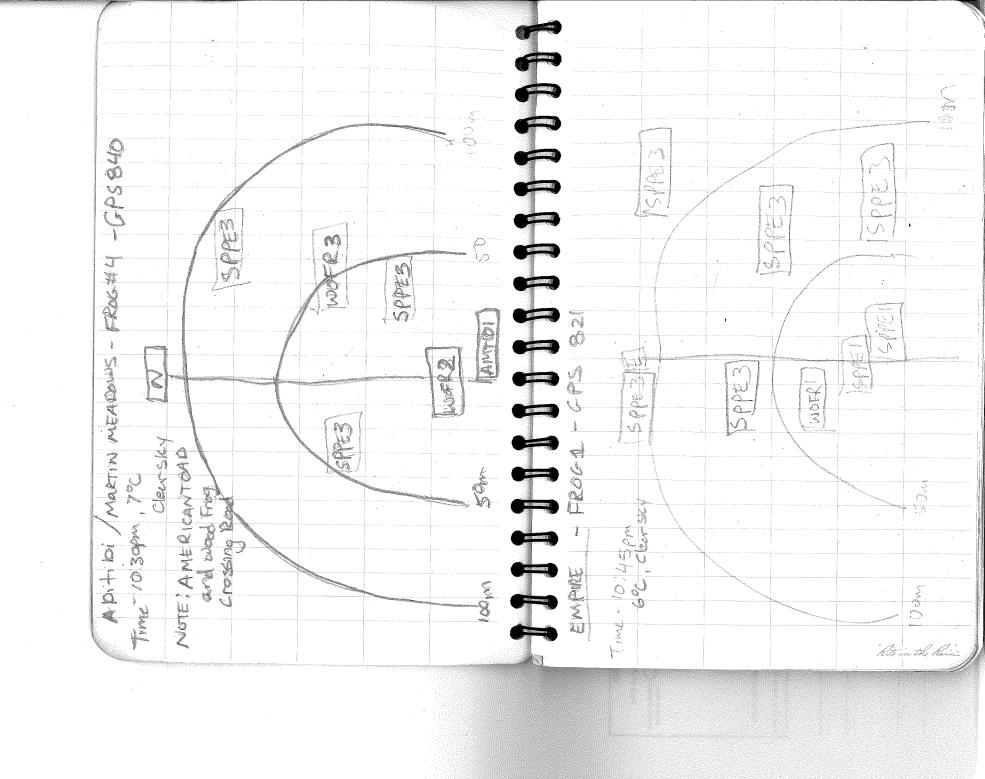
	No	The state of the s	N/o		<						
	DatePage	4.8									And property of the second of the second
	selfhea C							The state of the s			T
***************************************	hobbs sedge			$\dagger \dagger$							17
	06.000										+4
	Tabellus				+-						,
	Trembly apper (minative) become			++-	+						+-/
	more dominant along Northern			$\dagger \dagger$							+4
	porten of a soullet			++							+-4
	Caled			++							$+ \gamma$
	hyphbush cranbelly								++		
	mynbun (14 18ens)										+:/
											$+\omega$
	14.00	0.000		++		-	+++				$+\psi$
	seconmunded to keep wooded as	381		++							+-/-
	West of barn as a vinish barrie	2.1		+							+~~
	you can see the faims/hours	,	-	++							$+ \forall$
-	Call City	: <u>(</u>		+						+++	$+\gamma$
	field (NE pertion of wordlot)			+		+			-		+4
				+			+++			-	$+ \! \! \! \! \! \! \! \! \! \! \! \! \! \! \! \! \! \! \!$
											$+ \!$
				++					+		$+\psi$
***************************************											++
9-4				++			+++				$+ \psi$
											$+\!$
			HH	++			+++	+		+++	+4
											lig _{i di}

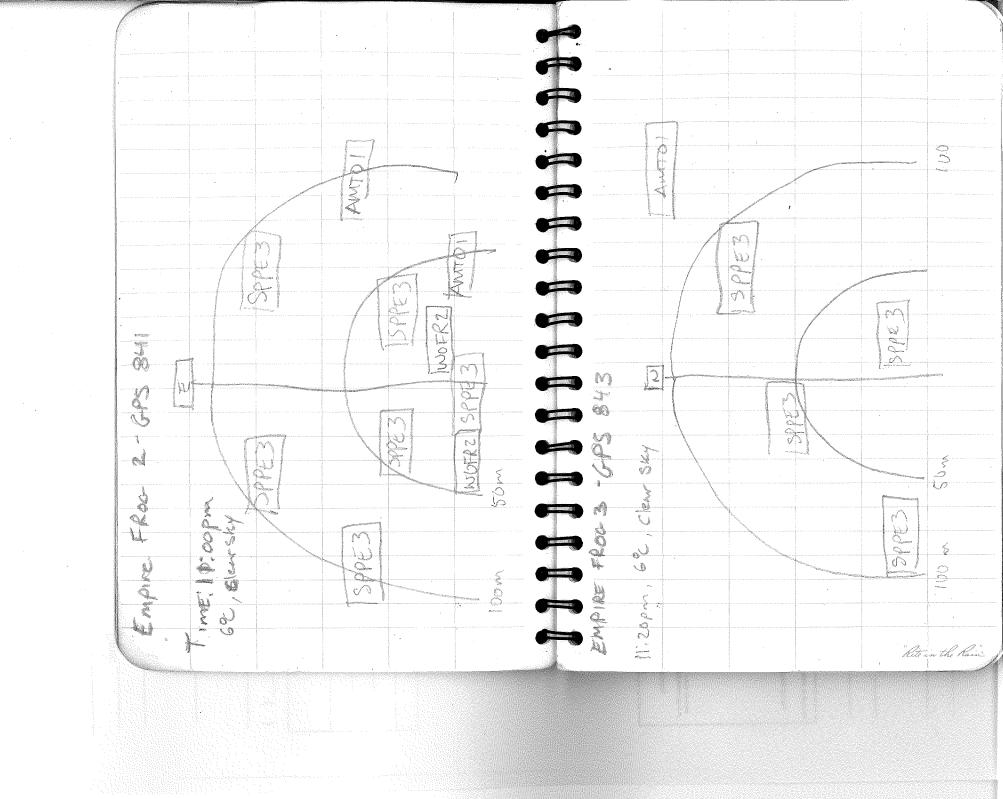


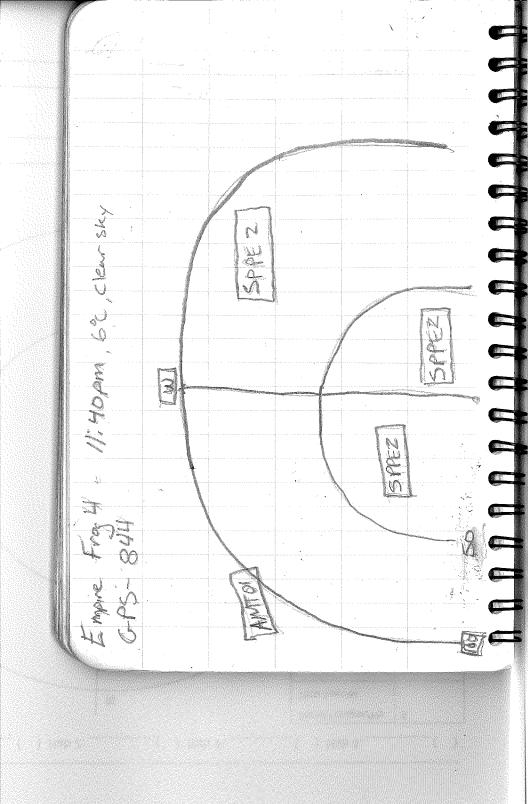
	ALLK - Some Some Some
818-ENDTRANSECT 3	Abrila - SMKE SUCKEY - 3:30pm
	831 - START TRANSECT V
96-1-1kl 1 2 1 0 1 1 9 1	832 - Ditch with Standing Wester
819 - Walked to Part Along Back Poparty line	- Possible Amphibian Location
	833-Point in Westlot
821 - SMALL Vernoul Pool	834-Stret Transect 2
-Photo#8914	
	835 - Spring Report Round Class-2
Martin Meadaw Northland -	835 - Spring Repertoant Class-2 - I wood from heard 836 - END TRANSET 2
START 1:30pm, 182, Party Clardy	831- FAID + PAINTS
82Z-START TRANSECT 1	
823- Rode Pile Along Property Boundary	
-Photo# 8915	
27/1 _ 7/1	
874 - Stream	
- Small wellow area	
- I wooth row heard	*
- Possible Amphibran Location	
-END TRANSECT 1	
825- Point in Woodlot	
826 - Start TRANSECT 2	Brown and the state of the stat
827- Point in woodlot	
828 - EXH the woodloot	
829 - Point along wedlot	
830-END-TRANSECT 2	
	"Rite in the in













Appendix B

Natural Resource Solutions Inc. Wetland Evaluations



1247D

February 21, 2012

Mr. Sean Male Hatch Energy 4342 Queen Street, Suite 500 Niagara Falls, ON L2E 7J7

Dear Mr. Male,

RE: Empire Solar Project

Summary of Wetland & Upland Vegetation Mapping,

Breeding Bird and Amphibian Call Surveys

Summary of Surveys

On behalf of Natural Resource Solutions Inc., I am pleased to provide the following which documents the work completed at the above noted solar project being proposed by Northland Power.

The objectives of this assignment were to complete vegetation mapping, amphibian surveys, breeding bird, and evening bird surveys.

Appendix I includes a list of study team members and their roles.

Vegetation

On site vegetation mapping occurred on June 22, 2011 (0830 - 1300hrs, weather 8℃, sunny, 65% cloud cover, wind – Beaufort scale 3). The standard Ontario Wetland Evaluation System (OWES) (OMNR 1993) was used by a Certified Wetland Evaluator to map and describe on-site wetlands, as well as wetlands within 120m of the project site.

Upland vegetation on the subject property and within 120m was described using the Forest Ecosystem Classification system (Taylor et al. 2000). Since this system focuses on woodland habitats, the standard Ecological Land Classification (ELC) System for Southern Ontario (Lee et al. 1998; Lee 2008) was used to classify meadow, thicket and other habitats not covered by the FEC.

In addition, a catchment basin boundary was identified that included the on-site wetlands. All wetlands in the catchment basin were also mapped and described using OWES June 21 to June 24, 2011. In this case, land access and the extent of the lands required that the mapping be completed using aerial photography supplemented with field checks of wetland polygons at strategic locations (primarily roadside).

Please see Appendix II for a list of polygon labels.

The wetlands within the catchment basin were evaluated using the standard OWES system for northern Ontario. A copy of the completed evaluation, including mapping, is included in Appendix III.

Amphibian Call Monitoring

On site amphibian surveys were completed on June 21, 2011 (2130 – 2200hrs, weather 15°C, 15% cloud cover, wind – Beaufort scale 2 to 4). The standard Marsh Monitoring Protocol (Bird Studies Canada 2009) was used in which 3 minute point counts were conducted at predetermined stations.

No amphibians were heard at any station.

The field data forms are included in Appendix IV.

Breeding Bird Surveys

On site breeding bird surveys were completed on 21 June, 2011 (0530 – 0700hrs, weather 13℃, 70% cloud cover, wind – Beaufort scal e 2) using the standard Ontario Breeding Bird methodology (Cadman et al. 2007).

The following species were observed during that period:

Species Observed	Observed	Possible	Probable	Confirmed
American Crow (Corvus brachyrhynchos)	Х			
American Goldfinch (Carduelis tristis)		S		
American Redstart (Setophaga ruticilla)		S		
American Robin (Turdus migratorius)			Р	
Black-and-white Warbler (Mniotilta varia)		S		
Black-capped Chickadee (Poecile atricapillus)		S		
Chestnut-sided Warbler (Dendroica pensylvanica)		S		
Common Loon (Gavia immer)		S		
Common Yellowthroat (Geothylpis trichas)		S		
Eastern Phoebe (Sayornis phoebe)		S		
Gray Catbird (Dumetella carolinensis)		S		
Least Flycatcher (Empidonax minimus)		S		
Red-eyed Vireo (Vireo olivaceus)		S		
Red-winged Blackbird (Agelaius phoeniceus)			Р	
Sandhill Crane (Grus canadensis)			Р	
Savannah Sparrow (Passerculus sandwichensis)		S		
Scarlet Tanager (Piranga olivacea)		S		
Song Sparrow (Melospiza melodia)		S		
Veery (Catharus fuscenscs)		S		
White-throated Sparrow (Zonotrichia albicollis)		S		

Observed

- X Species observed in its breeding season with no evidence of breeding
- H Species observed in its breeding season in suitable nesting habitat
- S Singing male present of breeding calls heard in breeding season in suitable nesting habitat
- P Pair observed in their breeding season in suitable nesting habitat
- T Permanent territory presumed through registration of territorial song on at least 2 days, one week or more apart at the
- D Courtship or display between a male and female or 2 males including courtship feeding and copulation
- V Visiting probable nest site
- A Agitated behaviour or anxiety calls of an adult
- B Brood patch on adult female or cloacal protuberance on adult male
- N Nest building or excavation of nest site

Confirmed

- DD Distraction display or injury feigning
- NU Used nest or egg shell found (occupied/laid this season)
- FY Recently fledged young or downy young
- AE Adults leaving or entering nest site in circumstances indicating occupied nest
- FS Adult carrying faecal sac
- CF Adult carrying food for young
- NE Nest containing eggs NY Nest with young seen or heard

Evening Bird Surveys

Surveys for birds that are primarily active in the evening were conducted at the project site. The surveys were completed on June 21, 2011 (2130 - 2200hrs, weather 15℃, 15% cloud cover, wind – Beaufort scale 2 to 4). No evening birds were heard on site.

Other species observed during evening bird surveys included:

White-tailed Deer (Odocoileus virginianus)

References

- Bird Studies Canada. 2009. Marsh Monitoring Program Participant's Handbook for Surveying Amphibians. 2009 Edition. Published by Bird Studies Canada in Cooperation with Environment Canada and the U.S. Environmental Protection Agency. February 2009.
- Cadman, M.D., D.A. Sutherland, G.G. Beck, D. Lepage and A.R. Couturier. 2007. Atlas of the Breeding Birds of Ontario. Available online at: http://www.birdsontario.org/atlas/index.jsp
- Lee, H.T., W.D. Bakowsky, J. Riley, J. Bowles, M. Puddister, P. Uhlig and S. McMurray. 1998. Ecological Land Classification for Southern Ontario: First Approximation and its Application. Ontario Ministry of Natural Resources, Southcentral Science Section, Science Development and Transfer Branch. SCSS Field Guide FG-02.
- Lee, H. 2008. Southern Ontario Ecological Land Classification Vegetation Type List. Ontario Ministry of Natural Resources: London, Ontario.
- Ontario Ministry of Natural Resources. 1993. Ontario Wetland Evaluation System. Northern Manual. Revised 1994 & 2002)
- Ontario Ministry of Natural Resources. 2011. Northeast Nightjar Survey Techniques (Draft). Sudbury District MNR
- Taylor, K.C. et al. 2000. A Field Guide to Forest Ecosystems of Northeastern Ontario. 2nd Edition. NEST Field Guide FG-001.

Team Member Qualification Role Project Management, David Stephenson Certified Wetland Evaluator Certified ELC Reporting Certified OWES **Certified Arborist** Jessica Grealey Terrestrial and Wetland Site Assessment Biologist Certified ELC Tara Brenton Terrestrial and Wetland Site Assessment **Biologist** Certified ELC Certified OWES **Certified Arborist** Charlotte Moore Terrestrial Biologist Site Assessment Terrestrial Biologist Megan Pope Site Assessment, Data Analysis, Reporting Gerry Schaus Mapping GIS Technician

Appendix II Vegetation Codes

Appendix II

Within Project Site and 120m boundary

OWES CLASSIFICATIONS

tsS_{7 18}: [OWES: Tall Shrub Swamp]

*ts: speckled alder (Alnus incana spp. rugosa), red osier dogwood

(Cornus stolonifera)

gc: pale touch-me-not (*Impatiens palidia*), spinulose wood fern (*Dryopteris carthusiana*), fragrant bedstraw (*Galium triflorum*)

m: moss sp.

tsS₄₃₋₄₆:

[OWES: Tall Shrub Swamp]

*ts: speckled alder (Alnus incana spp. rugosa), bebb's willow (Salix

bebbiana)

ls: red osier dogwood (Cornus stolonifera), red raspberry (Rubus idaeus

ssp. idaeus)

gc: lady fern (Athyrium filix-femina var. angustum), tall meadowrue (Thalictrum pubescens), New England aster (*Symphyotrichum novae-angliae*), rough goldenrod (*Solidago rugosa ssp. rugosa*), Common

hairgrass (Deschampia flexuosa)

ne: reed canary grass (Phalaris arundinacea)

tsS₄₈:

[OWES: Tall Shrub Swamp]

ds: speckled alder (Alnus incana spp. rugosa)

*ts: speckled alder (*Alnus incana spp. rugosa*), Bebb's willow (*Salix bebbiana*), shining willow (*Salix lucida*), alder-leaved buckthorn

(Rhamnus alnifolia)

gc: wild mint (*Mentha arvensis ssp. borealis*), New England aster (*Symphyotrichum novae-angliae*), Yellow Water-crowfoot (*Ranunculus*)

flabellaris)

ne: Awl-fruited Sedge (*Carex stipata*), fox sedge (*Carex vulpinoidea*), reed canary grass (*Phalaris arundinacea*), tall oat grass (*Arrhenatherum*

elatius)

 neM_{42} :

[OWES: Narrow-leaved Emergents Marsh]

ls: bebb's willow (Salix bebbiana), speckled alder (Alnus incana spp.

rugosa), red raspberry (Rubus idaeus ssp. idaeus)

gc: new England aster (*Symphyotrichum novae-angliae*), rough goldenrod (*Solidago rugosa ssp. rugosa*), wild mint (*Mentha arvensis ssp. borealis*)

*ne: reed canary grass (Phalaris arundinacea), fox sedge (Carex

vulpinoidea), Small-fruited Bulrush (Scirpus microcarpus)

reM₁₄:

[OWES: Robust Emergents Marsh]

ds: speckled alder (Alnus incana spp. rugosa)

*re: common cattail (Typha latifolia)

ff: greater duckweed (Spirodela polyrhiza)

FEC CLASSIFICATIONS

ES6m: [FEC: Trembling Aspen-Black Spruce-Balsam Fir-Medium Soil] *Mixedwood stands on fresh to moderately moist, medium loamy to silty soils. Medium number of shrubs, herb rich).*

ES7m: [FEC: Trembling Aspen-White Birch-Medium Soil] Hardwood mixedwood stands on fresh to moist, medium loamy to silty soils. Medium number of shrubs and herbs, with abundant tall shrubs).

ES10: [FEC: Trembling Aspen-Black Spruce-Balsam Poplar-Moist Soil] Hardwood mixedwood stands on moist, sandy to clayey (all mineral soil types) soils. Medium number of shrubs, herb rich, speckled alder common).

ELC CLASSIFICATIONS

MEG: [ELC: Graminoid Meadow]

MEGM3-8: [ELC: Reed Canary Grass Graminoid Meadow Type] THDM2-8: [ELC: Raspberry Deciduous Shrub Thicket Type]

Outside of Project Site and 120m boundary

OWES CLASSIFICATIONS

cS_{1,2,13,27,32,33,34,37}:

[OWES: Coniferous Swamp]

hS₈:

[OWES: Deciduous Swamp]

 $\begin{array}{c} tsS_{3\text{-}5,10\text{-}12,16,17,19\text{-}24,38,39,81}; \\ [OWES: Tall Shrub Swamp] \end{array}$

 $neM_{15,28,40,41,83}$:

[OWES: Narrow-leaved Emergents Marsh]

reM₂₉:

[OWES: Robust Emergents Marsh]

FEC CLASSIFICATIONS

ES1r: [FEC: White Spruce-White Birch-Very Shallow Soil-Species Rich] Mixedwood dominated by white spruce and white birch on dry to fresh, very shallow soils (0-30cm) over bedrock. Medium number of shrubs, herb poor).

ES6m: [FEC: Trembling Aspen-Black Spruce-Balsam Fir-Medium Soil] Mixedwood stands on fresh to moderately moist, medium loamy to silty soils. Medium number of shrubs, herb rich).

ELC CLASSIFICATIONS

THDM2-8: [ELC: Raspberry Deciduous Shrub Thicket Type] WODM5-1: [ELC: Moist Poplar Deciduous Woodland Type]

MEMM3: [ELC: Fresh Mixed Meadow Ecosite]

APPENDIX III Wetland Evaluation

	Abitibi-Martir	n's Meadow-Empire We	tland Comp	lex		
	Wetland	d Evaluation Edition		2012		
		February 22, 2012				
		Comments				
Attached Documents in	nclude:					
Man of Interesponding						
Map of Interspersion	tland Complex Catchmo	ent Racin				
Vascular Plant List	trana complex catemin	ent Basin				
Fauna list						
		Additional Information	1			
OCC : 1N	A.1	1 1 1 1 3 A 3 A 1	F ' W	1 10	1	
Official Name: Evaluation Edition:	2012	bitibi-Martin's Meadow-		nd ID.:	iex	
Wetland Significance		Class: h Last Evaluated	wella		22, 2012	
Provincially Significat		h Last Updated		reditiary	22, 2012	
Special Planning Consi		Il Last Opdated			Scores	
Special Familia		<u> </u>			Biological:	132
					Social:	107
				Н	ydrological:	205
					al Features:	159
					Overall:	603
Submitted by:		esources Solutions Inc.	-			
Date:	Fel	bruary 22, 2012				

ID NAME: MINISTRATIV FFICE (if differ VATION AUT nin a designated OR REGIONA HIP: CONCESSION arate sheet if ne	A VE REGION: rent from Dis HORITY JU CA, check he AL MUNICI S: eccessary)	Abitibi-Mart I: Coch strict): URISDICTIO ere: PALITY:	ON: X Cochraneyer Conc. 1 Conc. 9 Lo	-Empire Wet STRICT: Coch	Cochrane Trane nrane nc. 10 Lots 12-19,
ID NAME: MINISTRATIV FFICE (if differ VATION AUT nin a designated OR REGIONA HIP: CONCESSION arate sheet if ne	A VE REGION: rent from Dis HORITY JU CA, check he AL MUNICI S: eccessary)	Abitibi-Mart I: Coch strict): URISDICTIO ere: PALITY:	tin's Meadow nrane DIS ON: X Cochra neyer Conc. 1 Conc. 9 Lo	-Empire Wet STRICT: Coch	Cochrane
MINISTRATIVE FICE (if differ VATION AUT on a designated OR REGIONALIP: CONCESSION arate sheet if ne D AIR PHOTO	rent from Disconnection of the control of the contr	i: Coch strict): URISDICTIO ere: PALITY:	ON: X Cochraneyer Conc. 1 Conc. 9 Lo	Cochane 1 Lot 17, Cor	Cochrane
TFICE (if differ VATION AUT nin a designated OR REGIONA HIP: CONCESSION arate sheet if ne	HORITY JU: CA, check he AL MUNICI	strict): JRISDICTIO ere: PALITY: Glackm	ON: X Cochraneyer Conc. 1 Conc. 9 Lo	Cock nne 1 Lot 17, Cor	nrane
vation aut nin a designated OR REGIONA HIP: CONCESSION arate sheet if ne	HORITY JU CA, check he AL MUNICII	ere:	Cochra	nne 1 Lot 17, Cor	
OR REGIONA HIP: CONCESSION arate sheet if ne	ICA, check he AL MUNICII IS: eccessary)	ere:	Cochra	nne 1 Lot 17, Cor	
OR REGIONALIP: CONCESSION arate sheet if ne	AL MUNICIDES SECONDARY	Glackm	Cochra neyer Conc. 1 Conc. 9 Lo	nne 1 Lot 17, Cor	
CONCESSION arate sheet if ne	(S:	Glackm	neyer Conc. 1 Conc. 9 Lo	nne 1 Lot 17, Cor	
CONCESSION arate sheet if ne	ecessary)		neyer Conc. 1 Conc. 9 Lo	1 Lot 17, Cor	nc. 10 Lots 12-19,
arate sheet if ne	ecessary)		Conc. 9 Lo		nc. 10 Lots 12-19,
arate sheet if ne	ecessary)		Conc. 9 Lo		
	REFERENC	Conc			ac. 8 Lots 12-18,
		CES	c. 7 Lots 13-18	B, Conc. 6 Lo	ts 16-17, Conc. 5 Lots
	T 1 -				
	_ Longitude	e:			
reference:		Zone: Grid:E	17 U 501243		Block: N <u>5442382</u>
Topographic Ser	ries:				
name(s)					
number(s)			edit	cion	
otographs: Date	photo taken:	Spr	ring 2005	Scale: Go	oogle Earth Imagery
ate numbers					
ate nameers.					
arate sheet if ne	ecessary)				
ase Map numbe	ers & scale				
1	otographs: Date late numbers:	otographs: Date photo taken:	late numbers: arate sheet if necessary) ase Map numbers & scale	arate sheet if necessary) ase Map numbers & scale	otographs: Date photo taken: Spring 2005 Scale: Getalate numbers: arate sheet if necessary)

b) Wetland c		vetland area:	-	hectares	3	
	omplex c	omprised of	11	individu	ual wetlands:	
Wetland U		er				Size of each
(for referen	nce)				-	wetland unit
*** 1 1 **		W.EE 004	Isolated	Palustrine	Riverine	Lacustrin
Wetland U		WET-001		33.71	21.00	_
Wetland U		WET-002		119.89	21.09	
Wetland U		WET-003		9.66		_
Wetland U		WET-004		6.09	01.05	10.04
Wetland U		WET-005		277.49	81.35	10.84
Wetland U		WET-006		10.97		
Wetland U		WET-007		5.19		
Wetland U		WET-008		2.03		
Wetland U		WET-009		1.53	-	
Wetland U Wetland U		WET-010 WET-011		14.93	2.60	
		WE1-011		98.15	3.60	
Wetland U					-	
Wetland U Wetland U						
Wetland U						
Wetland U						
Wetland U						_
Wetland U						
Wetland U						
Wetland U						
Wetland U						
Wetland U						-
Wetland U						
Wetland U						
Wetland U			0.00	579.64	106.04	10.84
		heets if necess		317.04	100.04	10.04
(Attach au	uitionai si	neets ii necess	ary)			
TO	'AI WET	LAND SIZE			696.52	ha

1.0 BIOLOGICAL COMPONENT

1.1 PRODUCTIVITY

1.1.1 GROWING DEGREE-DAYS/SOILS

GROV	VING DEGF	REE DAYS	S	OILS	
(check	one)		E	stimated F	ractional Area
1)		<1600		0.300	clay/loam
2)		1600-2000			silt/marl
3)	X	2000-2400			limestone
4)		2400-2800			sand
5)		2800-3000		0.200	humic/mesic
6)		>3000		0.500	fibric
_					granite

SCORING:

Growing	Clay-	Silt-	Lime-	Sand	Humic-	Fibric	Granite
Degree-	Loam	Marl	stone		Mesic		
Days							
<1600	12	11	9	7	7	6	4
1600-2000	15	13	11	9	8	7	5
2000-2400	18	15	13	11	9	8	7
2400-2800	22	18	15	13	11	9	7
2800-3000	26	21	18	15	13	10	8
>3000	30	25	20	18	15	12	9

(maximum score 30; if wetland contains more than one soil type,

evaluate based on the fractional area)

Steps required for evaluation: (maximum score 30 points)

- 1. Select GDD line in evaluation table applicable to your wetland;
- 2. Determine fractional area of the wetland for each soil type;
- 3. Multiply fractional area of each soil type by score;
- 4. Sum individual soil type scores (round to nearest whole number).

In wetland complexes the evaluator should aim at determining the percentage of area occupied by the categories for the complex as a whole.

Final Score Growing Degree-Days/Soils (maximum 30 points)

Northern Ontario Wetland Evaluation, D	Oata and Scoring Record	February 2012
1.1.2 WETLAND TYPE (Fractional Are	a = area of wetland type/total wetland area)
Fractional Area	Score	
Bog Fen Swamp 0.87	x 3 x 6 x 8 0.00 0.00 6.96	
Marsh 0.13	x 15 1.95	
	Wetland type score (maxi	mum 15 points)
1.1.3 SITE TYPE (Fractional Area = are	ea of site type/total wetland area)	
	Fractional Area	Score
Isolated	x 1 =	0.000
Palustrine (permanent or intermittent flow) Riverine	$\begin{array}{c ccccc} $	1.660
Riverine (at rivermouth) Lacustrine (at rivermouth Lacustrine (on enclosed	x 5 = x 5 =	0.000
bay, with barrier beach) Lacustrine (exposed to lake)	$\begin{array}{cccccccccccccccccccccccccccccccccccc$	0.000 0.040
	Sub Total: Site Type Score (ma	2.300 eximum 5 points) 2
1.2 BIODIVERSITY	v.	· · · ·
1.2.1 NUMBER OF WETLAND TYPES		
(Check only one)	Score	
1) one	9 points	
2) X two	13	
3) three four	20 30	
Nu	mber of Wetland Types Score (maximum	m 30 points) 13
1	4	

1.2.2 VEGETATION COMMUNITIES

Attach a separate sheet listing community (map) codes, vegetation forms and dominant species. Use the form on the following page to record percent area by dominant vegetation form. This information will be used in other parts of the evaluation.

Communities should be grouped by number of forms. For example, 2 form communities might appear as follows:

2 forms

Code	Forn	ns	Don	ninant Species	_		
M6	re,	ff	re,	Typha latifolia;	ff,	Lemna minor,	Wolffia
S1	ts,	gc	ts,	Salix discolor;	gc,	lmpatiens capen.	sis, Thelypteris palustris

Note that the dominant species for each form are separated by a semicolon. The dominant species (maximum of 2) within a form are separated by commas.

Scoring:

Total # of communities	Total # of communities	Total # of communities
with 1-3 forms = 40	with $4-5$ forms = 23	with 6 or more forms $= 1$
1 = 1.5 points	1 = 2 points	1 = 3 points
2 = 2.5	2 = 3.5	2 = 5
3 = 3.5	3 = 5	3 = 7
4 = 4.5	4 = 6.5	4 = 9
5 = 5	5 = 7.5	5 = 10.5
6 = 5.5	6 = 8.5	6 = 12
7 = 6	7 = 9.5	7 = 13.5
8 = 6.5	8 = 10.5	8 = 15
9 = 7	9 = 11.5	9 = 16.5
10 = 7.5	10 = 12.5	10 = 18
11 = 8	11 = 13	11 = 19
+.5 each additional	+.5 each additional	+ 1 each additional
community = 5.0	community = 5.0	community = 3.0

e.g., a wetland with 3 one form communities 8 six form communities would score:

4 two form communities

12 four form communities and

6+13.5+15=34.5=35 points

Vegetation Communities Score (maximum 45 points)

13

Northern Ontario Wetland Evaluation Data and Scoring Record		February 2012	
Wetland Name:	Abitibi-Martin's Meadow-Empire Wetland Complex		
Wetland Size (ha):	696.52		
Vegetation Form	% area in which form is dominant		
h	0.20		
С	30.20		
dh	0.00		
de	0.00		
ts	56.46		
ls	0.00		
ds	0.00		
gc	0.00		
m	0.00		
ne	8.82		
be	0.00		
re	4.37		
ff	0.00		
f	0.00		
su	0.00		
u (unvegetated)	0.00		
Total = 100%	100.00		
	6		

Northern Ontario	Wetland Evaluation Data and Scoring Record	February 2012
1 2 2 DIVERGITY O	E CLIDD OLINDRIO HADITAT	
(Check all appropriate	F SURROUNDING HABITAT	
(Спеск ан арргориан	s items(1))	
	recent burn (< 5 yr)	
	abandoned agricultural land	
	utility corridor	
X	deciduous forest	
	recent cutover or clearcut (<5 yr)	
X	coniferous forest	
X	mixed forest (at least 25% conifer and 75% deciduous or vice versa)	
X	crops	
	abandoned pits and quarries	
X	pasture	
	ravine	
X	fence rows	
X	open lake or deep river	
X	creek flood plain	
	rock outcrop	
Div	ersity of Surrounding Habitat Score (1 for each, maximum 7 points)	7
1 2 4 DDOVIMITY T	O OTHER WETLANDS	
	propriate category only)	Scoring
(Check first app	ropriate eategory only)	Scoring
1) x	Hydrologically connected by surface water to other wetlands	
	(different dominant wetland type) or open lake or river	
	within 1.5 km	8 points
		1
2)	Hydrologically connected by surface water to other wetlands	
	(same dominant wetland type) within 0.5 km	8
3)	Hydrologically connected by surface water to other wetlands	
	(different dominant wetland type), or open lake or river from	
	1.5 to 4 km away (Second Marsh Wetland)	5
4)	Hydrologically connected by surface water to other wetlands	
	(same dominant wetland type) from 0.5 to 1.5 km away	5
5	Will 0.751 6 d d 1 / 1/20	
5)	Within 0.75 km of other wetlands (different dominant wetland type)	
	or open lake or river, but not hydrologically connected by	_
	surface water	5
6)	Within 1 km of other wetlands but not bydrologically	
6)	Within 1 km of other wetlands, but not hydrologically	2
	connected by surface water	<u> </u>
7)	No wetland within 1 km	0
Pro	eximity to other Wetlands Score (Choose one only, maximum 8 points)	8
	•	
	7	

Northern Ontario Wetland Evaluation Data and Scoring	g Record	February 2012
1.2.5 INTERSPERSION		
Number of Intersections	C	
(Check one)	Score	
1) 26 or less	3	
2) 27 to 40	6	
3) 41 to 60	9	
4) 61 to 80	12	
5) 81 to 100	15	
6) 101 to 125	18	
7) 126 to 150	21	
8) 151 to 175 9) 176 to 200	24 27	
10) >200	30	
10) >200	30	
Interspersion Score (Choose one only maximum 30 points)	24
1.2.6 OPEN WATER TYPES		
Permanently flooded:		
(Check one)	Score	
1) x type 1	8	
2) type 1	8	
3) type 3	14	
4) type 4	20	
5) type 5	30	
6) type 6	8	
7) type 7	14	
8) type 8	3	
9) no open water	0	
Open Water Type Score (C	hoose one only maximum 30 points)	8
8		

February 2012

1.3 SIZE

696.52 hectares

Subtotal for Biodiversity

Size Score (Biological Component) (maximum 50 points)

37

Evaluation Table Size Score (Biological component)

Wetland	Total Score for Biodiversity Subcomponent									
size (ha)	<37	37-47	48-60	61-72			97-	109- 120	121- 132	>132
<20 ha	1	5	7	8	9	17	25	34	43	50
20-40	5	7	8	9	10	19	28	37	46	50
41-60	6	8	9	10	11	21	31	40	49	50
61-80	7	9	10	11	13	23	34	43	50	50
81-100	8	10	11	13	15	25	37	46	50	50
101-120	9	11	13	15	18	28	40	49	50	50
121-140	10	13	15	17	21	31	43	50	50	50
141-160	11	15	17	19	23	34	46	50	50	50
161-180	13	17	19	21	25	37	49	50	50	50
181-200	15	19	21	23	28	40	50	50	50	50
201-400	17	21	23	25	31	43	50	50	50	50
401-600	19	23	25	28	34	46	50	50	50	50
601-800	21	25	28	31	37	49	50	50	50	50
801-1000	23	28	31	34	40	50	50	50	50	50
1001-1200	25	31	34	37	43	50	50	50	50	50
1201-1400	28	34	37	40	46	50	50	50	50	50
1401-1600	31	37	40	43	49	50	50	50	50	50
1601-1800	34	40	43	46	50	50	50	50	50	50
1801-2000	37	43	47	49	50	50	50	50	50	50
>2000	40	46	50	50	50	50	50	50	50	50

Northern Ontario Wetland Eva	luation Data and Scoring Record	February 2012
	2.0 SOCIAL COMPONENT	
2.1 ECONOMICALLY VALU	JABLE PRODUCTS	
2.1.1 WOOD PRODUCTS		
Area of wetland forested (ha), i.e. only)	dominant form is h or c. Note that this is not	t wetland size. (Check one
	Score	
1) <5 ha		
2) 5 -25 ha		
3) 26 -50 ha	a 6	
4) 51- 100 ha	a 8	
5) 101 -200 ha		
6) X >200 ha	a 14	
Source of information:	NRSI mapping	
	Wood Products Score (Score one only, 1	maximum 14 points) 14
2.1.2 Lowbush Cranberry		Sagra (Changa ana)
(Check one) Present	1)	Score (Choose one) 2 points
Absent	2) 0	2 points 0
Source of information:		
	Lowbush Cranberry Score ((maximum 2 points)
2.1.3 Wild Rice		
(Check one)		Score (Choose one)
Present (at least 0.5 ha)	1) X	10 points
Absent	2)	0
Source of infolmation:	Cochrane MNR office	
	Wild Rice Score (maximum	10 points) 10
	10	

	aluation Data and	Scoring	Record			Februa	ry 2012
1.4 COMMERCIAL FISH (BA	IT FISH AND/OR	COARS	SE EISH)				
(Check one)	II IISII AND/OK	COAK	DL 11311)		Score (Cl	noose oi	ne)
Present	1)		X		12 points		
Absent	2)				0		
ource of information:		NRSI					
	Con	nmercia	al Fish Score (maxin	mum 12	points)		12
1.5 FURBEARERS							
(Consult Appendix 9)							
ame of furbearer		Sourc	ee of information				
beaver	3		field work				
red fox	3		field work				
red squirrel	3		field work				
marten	3		Cochrane MNR	office			
coring: 3 points for each species			Furbearer Score (n	maximuı	n 12 points	s)	12
coring: 3 points for each species 2.2 RECREATIONAL ACTIV	ITIES_			naximui	n 12 points	3)	12
	ITIES_		Furbearer Score (n	naximui	n 12 points	s)	12
	ITIES_	etland-A		t/	n 12 points Fishing		12
2.2 RECREATIONAL ACTIV	Type of We	etland-A	ssociated Use Nature Enjoyment	t/			12
2.2 RECREATIONAL ACTIV	Type of We Hunting 40 points 20	etland-A	ssociated Use Nature Enjoyment Ecosystem Study 40 points 20	t/	Fishing 40 points 20		12
2.2 RECREATIONAL ACTIV Intensity of Use High Moderate Low	Type of We Hunting 40 points 20 8	etland-A	ssociated Use Nature Enjoyment Ecosystem Study 40 points 20 8	t/ /	Fishing 40 points 20 8		12
Intensity of Use High Moderate Low Not possible/NotKnown	Type of We Hunting 40 points 20	etland-A	SSOCIATED USE Nature Enjoyment Ecosystem Study 40 points 20 8 0	t/ /	Fishing 40 points 20	X	12
Intensity of Use High Moderate Low Not possible/NotKnown Totals	Type of We Hunting 40 points 20 8 0	etland-A	ssociated Use Nature Enjoyment Ecosystem Study 40 points 20 8 0	t/ / X 0	Fishing 40 points 20 8 0	X 8	12
Intensity of Use High Moderate Low Not possible/NotKnown	Type of We Hunting 40 points 20 8 0	etland-A	ssociated Use Nature Enjoyment Ecosystem Study 40 points 20 8 0	t/ / X 0	Fishing 40 points 20 8 0	X 8	12
Intensity of Use High Moderate Low Not possible/NotKnown Totals (score one level for each of	Type of We Hunting 40 points 20 8 0	etland-A	ssociated Use Nature Enjoyment Ecosystem Study 40 points 20 8 0	t/ / X 0 maximur	Fishing 40 points 20 8 0	X 8	12
Intensity of Use High Moderate Low Not possible/NotKnown Totals (score one level for each of	Type of We Hunting 40 points 20 8 0	etland-A	ssociated Use Nature Enjoyment Ecosystem Study 40 points 20 8 0	t/ / X 0 maximur	Fishing 40 points 20 8 0	X 8	12
Intensity of Use High Moderate Low Not possible/NotKnown Totals (score one level for each of	Type of We Hunting 40 points 20 8 0	etland-A	SSOCIATED USE Nature Enjoyment Ecosystem Study 40 points 20 8 0 ores are cumulative; r	t/ X 0 maximum	Fishing 40 points 20 8 0	X 8	12

Northern Ontario Wetland Evaluation, Data and Scoring: R	ecord Februa	ry 2012
2.3 LANDSCAPE AESTHETICS		
2.5 LANDSCAPE AESTHETICS		
2.3.1 DISTINCTNESS		
(Check one)	Score (Choose one)	
Clearly distinct 1)	3 points	
Indistinct 2) X	0	
· 		
Landscape Distinctn	ess Score (maximum 3 points)	0
2.3.2 ABSENCE OF HUMAN DISTURBANCE		
(Charle and)	Sagra (Changa ana)	
(Check one) Human disturbances absent or nearly so	Score (Choose one) 7 points	
One or several localized disturbances	2) X 4	
Moderate disturbance; localized water pollution	3) 2	
Wetland intact but impairment of ecosystem quality	3)2	
intense in some areas	4) 1	
Extreme ecological degradation, or water pollution	,	
severe and widespread	5) 0	
Source of information: air photo	s, field work	
Absence of Human Distur	bance Score (maximum 7 points)	4
A A EDVICATION AND DUDI IC AWA DENIEGO		
2.4 EDUCATION AND PUBLIC AWARENESS		
2.4.1 EDUCATIONAL USES		
(Check one)	Score (Choose one)	
Frequent 1)	20 points	
Infrequent 2)	12	
No visits 3) X	0	
3)	O .	
Source of information: Cochr	ane MNR office	
Educational Us	ses Score (maximum 20 points)	0
2.4.2 FACILITIES AND PROGRAMS		
(check one)	Score (Che	oose one)
Staffed interpretation centre	1) 8 points	
No interpretation centre or staff but a system of	<u> </u>	
self-guiding trails or brochures available	2) 4	
Facilities such as maintained paths (e.g., woodchips)	· <u></u>	
boardwalks, boat launches or observation towers		
but no brochures or other interpretation	3)2	
No facilities or programs	4) X 0	
Source of information: Cochr	ane MNR office	
Facilities and Progra	ms Score (maximum 8 points)	0

Northern Ontario Wetland Evaluation	n, Data and Scorir	ng Rec	ord			February 2012	
2.4.3 RESEARCH AND STUDIES							
2.4.3 RESEARCH AND STUDIES (check appropriate spaces) Long term research has been done Research papers published in refere journal or as a thesis One or more (non-research) reports on some aspect of the wetland 's flo		X		Score 12 points 10 5 0			
Research and St	udies Score (Scor	e is cu	mula	tive, maxim	um 12	2 points)	0
2.5 PROXIMITY TO AREAS OF H	IIMAN SETTI EN	MENT	ין				
Circle the highest applicable score	UNIAN SETTLE	VIIVI	L	-			
Distance of wetland from	1)		2)	populati		3) population	
settlement	population> 10	,000		2,500 -10	,000	<2,500 or cotta community	_
1) Within or adjoining	40 points			26		16	
settlement							
2) 0.5 to 10 km from settlement	26			16	X	10	
3) 10 to 60 km from settlement	12			8		4	
4) >60 km from settlement	5			2		0	
5) >100 km from settlement	0	0		0	16	0	0
		U			10		U
Name of settlement:	Town	of Co	chrane	e			
Proxi	imity to Human S	ettlen	nent S	core (maxin	num 4	10 points)	.6
2.6 OWNERSHIP (FA= fraction Are	-			· ·		Score	
2.0 OWNERSHII (FA- Haction Arc)					Score	
FA of wetland in public or private on held under contract or in trust for we FA of wetland area in public owners FA of wetland area in private owners.	etland protection ship,not as above		1.	x x 00 x	10 8 4	= 0.00 = 0.00 = 4.00	
Source of information:	Cochrar	ne MN	R offi	ice			
		Own	ershin	Score (max	kimun	1 10 points)	4
			г				
	13						

February 2012

2.7 SIZE

696.52 hectares 80 Subtotal for Social

Evaluation Table for Size Score (Social Component)

Evaluation	Table	TOI SIZE SCO	ie (Sociai C	omponent)						
Wetland Size (ha)	Total for Size Dependent Score									
222 (23)	<31 31-45		46-60	61-75	76-90	91-105	106-109	121-135	136-150	>150
<2 ha	1	2	4	8	10	12	14	14	14	15
2 - 4ha	1	2	4	8	12	13	14	14	15	16
5 - 8ha	2	2	5	9	13	14	15	15	16	16
9 - 12ha	3	3	6	10	14	15	15	16	17	17
13-17	3	4	7	10	14	15	16	16	17	17
18-28	4	5	8	11	15	16	16	17	17	18
29-37	5	7	10	13	16	17	18	18	19	19
38-49	5	7	10	13	16	17	18	18	19	20
50-62	5	8	11	14	17	17	18	19	20	20
63-81	5	8	11	15	17	18	19	20	20	20
82-105	6	9	11	15	18	18	19	20	20	20
106-137	6	9	12	16	18	19	20	20	20	20
138-178	6	9	13	16	18	19	20	20	20	20
179-233	6	9	13	16	18	20	20	20	20	20
234-302	7	9	13	16	18	20	20	20	20	20
303-393	7	9	14	17	18	20	20	20	20	20
394-511	7	10	14	17	18	20	20	20	20	20
512-665	7	10	14	17	18	20	20	20	20	20
666-863	7	10	14	17	19	20	20	20	20	20
864-1123	8	12	15	17	19	20	20	20	20	20
1124-1460	8	12	15	17	19	20	20	20	20	20
1461-1898	8	13	15	18	19	20	20	20	20	20
1899-2467	8	14	16	18	20	20	20	20	20	20
>2467	8	14	16	18	20	20	20	20	20	20

Total Size Score (Social Component)

Northern Ontario Wetland Evaluation, Data and Scoring Record February 2012 ABORIGINAL AND CULTURAL HERITAGE VALUES Either or both Aboriginal or Cultural Values may be scored. However, the maximum score permitted for 2.8 is 30 points. Attach documentation. 2.8.1 ABORIGINAL VALUES Full documentation of sources must be attached to the data record. 1) Significant 30 points 2) Not Significant 0 3) Unknown 0 Total: 2.8.2 CULTURAL HERITAGE 30 points 1) Significant 2) Not Significant 0 3) 0 Unknown Total: Aboriginal Values/Cultural Heritage Score (maximum 30 points)

February 2012

3.0 HYDROLOGICAL COMPONENT

3.1 FLOOD ATTENUATION

If the wetland is a complex including isolated wetlands, apportion the l00 points according to area. For example if 10 ha of a l00 ha complex is isolated, the isolated portion receives the maximum proportional score of 10. The remainder of the wetland is then evaluated out of 90.

Step 1:	If wetland is entirely Isolate	d. go directly to Step 5.

If wetland is lacustrine and the ratio of wetland area: lake area is <0.1, or wetland is riverine on the St. Mary's River, go to Step 5

All other wetlands, go through steps 2, 3, 4 and 5.

Step 2: Determination of Upstream Detention Factor (DF)

(a)	Wetland area (ha)			696.52
(b)	Total area (ha) of upstream detention area	710.96		
	(include the wetland itself)			
(c)	Ratio of (a):(b)			0.98
(d)	Upstream detention factor: (c) x 2 =	1.96		1.00
	(maximum allowable factor = 1)			

Step 3: Determination of Peak Flow Attenuation Factor (AF)

(a)	Wetland area (ha)			696.52
(b)	Size of catchment basin (ha) upstream of			
	(include wetland itself in catchment area)	2198.44		
(c)	Ratio of (a):(b)			0.32
(d)	Wetland attenuation factor: (c) x 10 =	3.2		1.00
	(maximum allowable factor = 1)			

Step 4: Determination of Wetland Surface Form Factor (FF)

From the list below, select the surface form which best describes the wetland.

	1 actor	
Flooded with little or no aquatic vegetation		0
Flooded but with submergent, emergent or floating vegetation		0.2
Flat (lawn) vegetation (typical of fens)		0.5
Hummock-depression microtopography	X	0.7
Patterned (e.g., string bog, ribbed fen)		1
Surface Form Factor (FF)	0.7	

(Maximum allowable factor = 1)

Factor

February 2012

Step 5:

1. Wetland is entirely Isolated 100 points

2. Wetland is lacustrine and the ratio of 0 points

wetland area: lake area is <0.1

3. Wetland is riverine along the St. Mary's River 0 points

4. For all other wetlands*, calculate as follows:

a) Upstream Detention Factor (DF) (Step 2)
b) Wetland Attenuation Factor (AF) (Step 3)
c) Surface Form Factor (FF) (Step 4)
0.70

 $[(DF + AF + FF)/3] \times 100*$ 90

*Unless wetland is a complex including isolated portions -- see above

Total Flood Attenuation Score (maximum 100 points)

or

3.2 GROUND WATER RECHARGE

3.2.1 SITE TYPE

(a) Wetland > 50% lacustrine (by area) or located on the

St. Mary's River

Score = 0

(b) Wetland not as above. Calculate final score as follows:

(FA= area of site type/total area of wetland)

	0.83	FA of isolated or palustrine wetland	X	20	=	16.60
	0.15	FA of riverine wetland	X	5	=	0.75
Ī	0.02	FA of lacustrine wetland (wetland <50% lacustrine)	X	0	=	0.00

Site Type Score: (maximum 20 points)

3.2.2 SOILS

EVALUATION:

Dominant Wetland Type	Sand, loam, gravel, till		Clay or bedrock	
Lacustrine or on St. Mary's River	0		0	
Isolated	10		5	
Palustrine	7	X	4	
Riverine (not on St. Mary's River)	5		2	
Totals		7		0

Hydrological Soil Class Score (maximum 10 points)

February 2012

3.3 DOWNSTREAM WATER QUALITY IMPROVEMENT

3.3.1 WATERSHED IMPROVEMENT FACTOR

Calculation of Watershed Improvement Score is based upon the fractional area (FA) of each site type within the wetland. FA = area of site type/total area of the wetland.

Site Type	<u>Impro</u>	vement Fac	tor (IF	<u>)</u>	
Isolated	FA	0	X	0.5 =	0.00
Riverine	FA	0.15	X	1 =	0.15
Palustrine with no inflow	FA	0	X	0.7 =	0.00
Palustrine with inflows	FA	0.83	X	1 =	0.83
Lacustrine on lake shoreline	FA	0.02	X	0.2 =	0.004
Lacustrine at lake inflow or outflow	FA	0	X	1 =	0.00

Watershed Improvement Score (IF x 30) (maximum = 30)

29.52

3.3.2 ADJACENT AND WATERSHED LAND USE

EVALUATION

Step 1: Determination of Maximum Initial Score

Wetland on the Great Lakes or St. Mary's River (Go to Step 5a)

X All other wetlands (Go through steps 2, 3,4 and 5b)

Step 2: Determination of Broad Upslope Land Use (BLU)

Assess broad upslope land uses within the previous 5 years, agriculture, or other activities which alter the natural vegetation cover in an extensive manner.

Choose one		Score
>50% of catchment basin		20
20-50% of catchment basin		14
<20% of catchment basin	X	4

Score for BLU

4

Step 3: Determination of Linear Upslope Land Uses (LUU)

Assess linear upslope uses (LUU) e.g., roads, railways, hydro corridors, pipelines, etc., crossing the upslope catchment within 200m of the wetland boundary.

Choose the highest only	Score
Major corridor*	15
Secondary corridor	11
Tertiary corridor	X 6
Temporary or abandoned	3
None	0

Score for LUU

6

Major, secondary and tertiary roads are those that are indicated as such on the provincial highways maps. Major hydro corridors are trunk lines coming directly from a generating station. Major pipelines are transcontinental lines. Secondary corridors are regional distribution lines (i.e. multi-cable hydro corridors not emanating directly from a generating station or regional gas distribution lines). Tertiary corridors are single hydro lines or local gas distribution lines (i.e. to domestic users).

	Present 15 Not present X 0	Score for PS	0		
<u>tep 5:</u>	Calculation of total score for A	djacent and Watershed	Land Use		
	Wetland on the Great Lakes or St. M. All other wetlands, calculate as follows:				
		Final Score Bl	LU+LUU+P\$	10	
.3.3 VE	EGETATION FORM				
	oose the category that best describes getation of the wetland	s the			
Em	tees, shrubs or herbs (h, c, ts, ls, gc) hergents, submergents (ne, re, be, f, tele or no vegetation (u)	ff, su)	Sco 8 pc 10	re pints	
3.4	Do CARBON SINK	ominant Vegetation For	m Score (ma	eximum 10 points)	8
Che	oose the category that best describes	s the wetland			
1)	Wetland a bog or fen with >50%	organic soils		15 points	
2)	Wetland has organic soils occupy of the area (i.e. mainly mineral o	=		6	
2)	soils, any wetland type)				
3)	soils, any wetland type) Marshes and swamps with >50%	organic soil	X	9	
		-	X	9	
3)	Marshes and swamps with >50%	oils organic			9
3)	Marshes and swamps with >50%	oils organic		0	9
3)	Marshes and swamps with >50%	oils organic		0	9
3)	Marshes and swamps with >50%	oils organic		0	9

Northern Ontario Wetland Evaluation

February 2012

Northern	Ontario	Wetland	Eval	nation
Normen	Omano	vv Cuanu	Lvai	uauon

3.5 SHORELINE EROSION CONTROL

From the wetland vegetation map determine the <u>dominant</u> vegetation type within the erosion zone for <u>lacustrine and riverine site type areas only.</u> Score according to the factors listed below.

Step 1:

Score

Wetland entirely isolated or palustrine

Any part of the Wetland riverine or lacustrine (proceed to Step 2)

0

Step 2:

Choose the one characteristic that best describes the shoreline vegetation (see text for a definition of shoreline)

			Score
1)		Trees and shrubs	15
2)	X	Emergent vegetation	8
3)		Submergent vegetation	6
4)		Other shoreline vegetation	3
5)		No vegetation	0

Shoreline Erosion Control Score (maximum 15 points)

8

3.6 GROUNDWATER DISCHARGE

(Circle the characteristics that best describe the wetland being evaluated and then sum the scores)

Category		C	Catchment Interaction			
Wetland type	Bog = 0		Swamp/Marsh = 2	2	Fen = 5	
Basin topography	Flat/Rolling = 5		Hilly = 2		Major relief	
		5			break = 5	
Wetland area: Upslope	Large (>50%) = 0		Moderate		Small ($<5\%$) = 5	
catchment area			(6-50%) = 2	2		
Lagg Development	None found $= 0$	0	Minor = 2		Extensive $= 5$	
Seeps at wetland	None found $= 0$		1-3 seeps = 5		4 or more	
edge		0			seeps = 10	
Iron precipitates	None = 0		1-3 deposits = 2		4 or more	
evident at edge		0			deposits = 5	
Surface marl deposits	None = 0	0	1-3 deposits = 2		>3 = 5	
Wetland pH	Low < 4.2 = 0		Moderate $4.2-5.7 = 5$		High $> 5.7 = 10$	10
Catchment soil	Patchy = 0		Thin $(<20cm) = 2$		Thick $= 5$	
coverage						5
Catchment soil	Low = 0		Moderate = 2		High = 5	
permeability				2		
Totals		5		6		15

(Scores are cumulative maximum score 30 points)

Groundwater Discharge Score (maximum 30 points)

Northern Ontario Wetland Evaluation Data and Scoring Reco

4.0 SPECIAL FEATURES COMPONENT

4.1 RARITY

4.1.1 WETLANDS

Hills Site Region and Site District (5E only):
Wetland type (check one or more)

| Bog | Fen | X | Swamp | X | Marsh

Evaluation Table for Scoring Rarity of Wetland Type.

Unit	Site Region		_	_	_
Number	& District	Marsh	Swamp	Fen	Bog
2E	James Bay	20	20	0	20
2W	Big Trout Lake	20	20	0	10
3E	Lake Abitibi	20	20	10	0
3W	Lake Nipigon	20	20	10	0
3S	Lake St. Joseph	20	20	10	0
4E	Lake Temagami	20	20	10	0
4W	Pigeon River	20	10	20	0
4S	Wabigoon Lake	20	10	20	0
5E-1	Thessalon	10	0	30	20
5E-2	Gore Bay	20	0	20	20
5E-3	La Cloche	20	0	30	20
5E-4	Sudbury	10	0	30	10
5E-5	North Bay	10	0	20	0
5E-6	Tomiko	10	0	20	0
5E-7	Parry Sound	20	0	30	20
5E-8	Huntsville	20	0	30	20
5E-9	Algonquin Park	10	0	30	0
5E-10	Brent	20	0	30	0
5E-11	Bancroft	0	10	30	10
5E-12	Renfrew	0	0	30	10
5E-13	Batchewana	10	0	10	30
5-S	Lake of the Woods	10	10	20	10

Rarity of Wetland Type Score (maximum 70 points)

40

Northern Ontario Wetland Evaluation	, Data and Scoring Record	Fel	oruary 2012
3.1.2 SPECIES			
4.1.2.1 BREEDING HABITAT	FOR AN ENDANGERE	D SPECIES	
Name of species		Source of information	
-		¬	
1)			
2)			
4)			
5)			
Total:	0		
ttach documentation.		_	
ooring:			
coring: For one species	250 points		
For each additional species	250 points		
core is cumulative, no maximum score)			
Breeding Habitat for En	ndangered Species Score (1	no maximum)	0
4.1.2.2 TRADITIONAL MIGRATIONAL	ON OR FEEDING HABIT	TAT FOR AN ENDANGERE	D SPECIES
Name of species 1)		Source of information	
2)			
3)			
4)			
5)			
Total:	0		
ttach documentation.			
coring:			
For one species For each additional species	150 points 75		
core is cumulative, no maximum score)			
Traditional Habita	at for Endangered Species	Score (no maximum)	0

4.1.2.3	PROVINCIALLY SIGN	, Data and Scoring R		ES	February 2012
			or Leil		
Name	of species			Source of inform	ation
					_
4)					
5)					
6)					
7)					
8)					
12)					
1.4)					
15)					
	separate list if necessary	; Attach documentar	tion		
•		•			
1 species	- 50 points	14 spacies	d: _	154	
1 species 2 species	= 50 points = 80	14 species	=	154 156	
2 species	= 50 points = 80 = 95	15 species		154 156 158	
2 species	= 80		= =	156	
2 species3 species4 species5 species	= 80 = 95	15 species 16 species 17 species 18 species	= = =	156 158	
2 species3 species4 species5 species6 species	= 80 = 95 = 105 = 115 = 125	15 species 16 species 17 species 18 species 19 species	= = =	156 158 160 162 164	
2 species 3 species 4 species 5 species 6 species 7 species	= 80 = 95 = 105 = 115 = 125 = 130	15 species 16 species 17 species 18 species 19 species 20 species	= = = = = =	156 158 160 162 164 166	
2 species3 species4 species5 species6 species7 species8 species	= 80 = 95 = 105 = 115 = 125 = 130 = 135	15 species 16 species 17 species 18 species 19 species 20 species 21 species	= = = = = = =	156 158 160 162 164 166 168	
2 species3 species4 species5 species6 species7 species8 species9 species	= 80 = 95 = 105 = 115 = 125 = 130 = 135 = 140	15 species 16 species 17 species 18 species 19 species 20 species 21 species 22 species	= = = = =	156 158 160 162 164 166 168 170	
2 species 3 species 4 species 5 species 6 species 7 species 8 species 9 species 0 species	= 80 = 95 = 105 = 115 = 125 = 130 = 135 = 140 = 143	15 species 16 species 17 species 18 species 19 species 20 species 21 species 22 species 23 species	= = = = = = = =	156 158 160 162 164 166 168 170	
2 species 3 species 4 species 5 species 6 species 7 species 8 species 9 species 10 species 11 species	= 80 = 95 = 105 = 115 = 125 = 130 = 135 = 140 = 143 = 146	15 species 16 species 17 species 18 species 19 species 20 species 21 species 22 species 23 species 24 species	= = = = = = = = =	156 158 160 162 164 166 168 170 172	
2 species 3 species 4 species 5 species 6 species 7 species 8 species 9 species 10 species 11 species 12 species	= 80 = 95 = 105 = 115 = 125 = 130 = 135 = 140 = 143 = 146 = 149	15 species 16 species 17 species 18 species 19 species 20 species 21 species 22 species 23 species	= = = = = = = =	156 158 160 162 164 166 168 170	
2 species 3 species 4 species 5 species 6 species 7 species 8 species 9 species 10 species 11 species 12 species 13 species d one point for	= 80 = 95 = 105 = 115 = 125 = 130 = 135 = 140 = 143 = 146	15 species 16 species 17 species 18 species 19 species 20 species 21 species 22 species 23 species 24 species 25 species	= = = = = = = = = = = = = = = = = = = =	156 158 160 162 164 166 168 170 172 174	= 178
2 species 3 species 4 species 5 species 6 species 7 species 8 species 9 species 10 species 11 species 12 species 13 species d one point for onts etc.)	= 80 = 95 = 105 = 115 = 125 = 130 = 135 = 140 = 143 = 146 = 149 = 152 every species past 25 (fo	15 species 16 species 17 species 18 species 19 species 20 species 21 species 22 species 23 species 24 species 25 species	= = = = = = = = = = = = = = = = = = = =	156 158 160 162 164 166 168 170 172 174	= 178
2 species 3 species 4 species 5 species 6 species 7 species 8 species 9 species 10 species 11 species 12 species 13 species	= 80 = 95 = 105 = 115 = 125 = 130 = 135 = 140 = 143 = 146 = 149 = 152 every species past 25 (fo	15 species 16 species 17 species 18 species 19 species 20 species 21 species 22 species 23 species 24 species 25 species	= = = = = = = = = = = = = = = = = = =	156 158 160 162 164 166 168 170 172 174 176 points, 27 species	
2 species 3 species 4 species 5 species 6 species 7 species 8 species 9 species 10 species 11 species 12 species 13 species 14 species 15 species 16 species 17 species 18 species 19 species 19 species 10 species 11 species 11 species 12 species 13 species 14 species 15 species 16 species 17 species 18 species 19 species 10 species 11 species 12 species 13 species 14 species 15 species 16 species 17 species 18 species 19 species 10 species 11 species 11 species 12 species 13 species	= 80 = 95 = 105 = 115 = 125 = 130 = 135 = 140 = 143 = 146 = 149 = 152 every species past 25 (fo	15 species 16 species 17 species 18 species 19 species 20 species 21 species 22 species 23 species 24 species 25 species	= = = = = = = = = = = = = = = = = = =	156 158 160 162 164 166 168 170 172 174 176 points, 27 species	

(Scientific names must be recorded) Common Name Scientific Name Source of informa 1) 2) 3) 4) 5) 6) 7) 8) 9) 10) 11) 11) 12) 13) Attach separate list if necessary; Attach documentation ring: mber of provincially significant plant species in the wetland: Decies = 50 points				ation, Data and				February 2012
Common Name Scientific Name Source of informa 1) 2) 3) 4) 5) 6) 7) 8) 8) 9) 10) 111 122 133 144 155 Attach separate list if necessary; Attach documentation ring: mber of provincially significant plant species in the wetland: becies = 50 points	4.1.2.4	PRC	OVINCIALLY	SIGNIFICANI	PLANT SPE	CIES		
2) 3) 4) 5) 6) 77 88) 99 100 111 122 133 144) 155 Attach separate list if necessary; Attach documentation wring: mber of provincially significant plant species in the wetland: becies = 50 points	,			e recorded)	Scientific N	ame	Sour	ce of information
2) 3) 4) 5) 6) 77 88) 9) 100 111 112) 133 144) 155 Attach separate list if necessary; Attach documentation ring: mber of provincially significant plant species in the wetland: secies = 50 points	45							
3) 4) 5) 6) 7) 8) 9) 10) 111 12) 13) 144) 15) Attach separate list if necessary; Attach documentation ring: There of provincially significant plant species in the wetland: Decies = 50 points								
4) 50 66 77 88 99 99 99 99 99 99 99 99 99 99 99 99					-			
5) 6) 7) 8) 9) 10) 111 112 13) 144 15) Attach separate list if necessary; Attach documentation ring: nber of provincially significant plant species in the wetland: ecies = 50 points								
6) 7) 8) 9) 10) 11) 12) 13) 14) 15) 15								
7) 8) 9) 100 111 112 123 133 144 145 155 145 155 156 156 156 156 156 156 156 156 15					-			
8) 9					-			
9) 10) 11) 12) 13) 14) 15) Attach separate list if necessary; Attach documentation ring: There of provincially significant plant species in the wetland: Decies = 50 points								
10) 11) 12) 13) 14) 15) Attach separate list if necessary; Attach documentation ring: mber of provincially significant plant species in the wetland: pecies = 50 points								
11) 12) 13) 14) 15) Attach separate list if necessary; Attach documentation ring: mber of provincially significant plant species in the wetland: pecies = 50 points								
12) 13) 14) 15) Attach separate list if necessary; Attach documentation ring: mber of provincially significant plant species in the wetland: pecies = 50 points								
Attach separate list if necessary; Attach documentation ring: mber of provincially significant plant species in the wetland: pecies = 50 points					-			
Attach separate list if necessary; Attach documentation ring: mber of provincially significant plant species in the wetland: pecies = 50 points					-			
Attach separate list if necessary; Attach documentation ring: mber of provincially significant plant species in the wetland: becies = 50 points								
ring: mber of provincially significant plant species in the wetland: pecies = 50 points								
pecies = 80	moer or prov	vinciany	significant pia	ant species in ti	ie wettaliu.			
pecies = 80	pecies	=	50 points	14 species	s =	154		
pecies = 105	pecies	=	80			156		
pecies = 115	pecies	=	95	16 species	=	158		
pecies = 125		=	105	17 species	=	160		
pecies = 130		=	115	18 species	; =	162		
pecies = 135	pecies	=	125	19 species	=	164		
pecies = 140	-	=	130	20 species	; =	166		
species = 143		=						
species = 146		=		_				
species = 149 25 species = 176 species = 152 d one point for every species past 25 (for example, 26 species = 177 points, 27 species = 178 nts etc.)	•	=		_				
species = 152 d one point for every species past 25 (for example, 26 species = 177 points, 27 species = 178 nts etc.)		=						
d one point for every species past 25 (for example, 26 species = 177 points, 27 species = 178 nts etc.)				25 species	=	176		
nts etc.)	species	=	152					
Provincially Significant Plant Species Score (no maximum)	_	for every	y species past 2	25 (for example	e, 26 species =	177 points, 27	7 species = 178	
Provincially Significant Plant Species Score (no maximum)	,							
• • • • • • • • • • • • • • • • • • • •				aially Clamifica	ant Plant Sno	ciac Scara (na	movimum)	

Northern Ontario Wetland Evaluation, Data and Scoring Reco
--

4.1.2.5 REGIONALLY SIGNIFICANT SPECIES (SITE REGION)

Scientific names must be recorded for plant species. Lists of significant species must be approved by MNR.

SIGNIFICANT IN SITE REGION:

Common Name		Scientific Name	Source of information
1)	eastern phoebe	Sayornis phoebe	NRSI field work
2)	gray catbird	Dumetella carolinensis	NRSI field work
3)	northern cardinal	Cardinalis cardinalis	NRSI field work
4)	sandhill crane	Grus canadensis	NRSI field work
5)	scarlet tanager	Piranga olivacea	NRSI field work
6)			
7)			
8)			
9)			
10)			·
11)			·
12)			· •
13)			
14)			
15)			

Attach separate list if necessary. Attach documentation.

No. of species significant in Site Region

1 species	=	20	6 species	=	55
2 species	=	30	7 species	=	58
3 species	=	40	8 species	=	61
4 species	=	45	9 species	=	64
5 species	=	50	10 species	=	67

Add one point for every species past 10 (no maximum score).

Significant Species (Site Region) Score (no maximum)

^{**} Score only if there is an approved list Scoring:

Northern	Ontario	Wetland	Eva	luation,	Data	and	Scoring	Record

4.2.1.6 LOCALLY SIGNIFICANT SPECIES (SITE DISTRICT)

Scientific names must be recorded for plant species. Lists of significant species must be approved by MNR.

Common Name	Scientific Name	Source of information
1		
2		
3		<u> </u>
4		
5		
6		
7		
8		
9		
10		
11		
12		
13		
14		
15		<u> </u>
16		<u> </u>
17		
18		

Attach separate list if necessary. Attach documentation.

Scoring:

No. of species significant in Site District

1 species	=	10	6 species	=	41
2 species	=	17	7 species	=	43
3 species	=	24	8 species	=	45
4 species	=	31	9 species	=	47
5 species	=	38	10 species	=	49

For each significant species over 10 in the wetland, add 1 point.

 $Locally\ Significant\ Species\ (Site\ District)\ Score\ (no\ maximum)$

Northern Ontario Wetland Evaluation February 2012 4.1.2.7 SPECIES OF SPECIAL STATUS Black Duck Suitable breeding habitat present and within assessment range (Figure 17) Assessment Category Check one Score 40-80 Indicated Pairs/100 km sq 25 points 20-40 Indicated Pairs/100 km sq 20 10-20 Indicated Pairs/100 km sq X 15 5-10 Indicated Pairs/100 km sq 10 1-5 Indicated Pairs/100 km sq 5 0 Habitat not suitable 0 Out of assessment range Black Duck Score (maximum 25 points) 4.2 SIGNIFICANT FEATURES AND/OR FISH & WILDLIFE HABITAT 4.2.1 NESTING OF COLONIAL WATERBIRDS Status Name of species Source of Information Score Currently nesting 50 points Known to have nested 25 within past 5 years Active feeding area (great blue heron excluded) 15 None known X 0 Attach documentation (nest locations etc., if known) Colonial Waterbirds Score (maximum 50 points) 4.2.2. WINTER COVER FOR WILDLIFE (Check only highest level of significance) Score (one only) Provincially significant 100 1) 2) Significant in Site Region 50 Significant in Site District 25 3) 3) Locally significant 10 Little or poor winter cover present 0 4) Source of information: Winter Cover for Wildlife Score (maximum 100 points) 0

Northe	rn Ontario Wetland Evaluation	, Data and S	Scoring Record		Febr	uary 2012
4.2.3 WA	TERFOWL STAGING AND/O	OR MOULT	ING			
(Check on	ly highest level of significance	for both sta	ging and moultin	ar score is cum	ulative	
	umns, maximum score 150)	101 bour su	gilig and moutan	g, score is cuiii	uiative	
	, in					
		Staging	Score	Moulting	Score	
			(one only)		(one only)	
1)	Nationally significant		150		150	
2)	Provincially significant		100		100	
3)	Regionally significant		50		50	
4)	Known to occur		10		10	
5)	Not possible	T/	0	N/	0	
6)	Not known	X	0	X	0	
	Total:		_	0		
Source of i	information:					
Bource of		l Moulting	and Staging Sco	re (maximum	150 points)	0
					,	
4.2.4 WA	TERFOWL BREEDING					
		_				
	(Check only highest level of	significance) Sco	ore		
1)	Provincially sign			00		
2)	Regionally signif	ficant		50		
3)	X Habitat suitable	11.	1	10		
4)	Habitat not suital	ble		0		
Source of i	information:		field work			
		Waterfow	l Breeding Score	e (maximum l0	OO points)	10
		05	amo			
4.2.5 MIC	GRATOR PASSERINE, SHOI	REBIRD OF	RAPTOR STO	POVER AREA		
	(abaak highast annliaghle cat	22041)				
	(check highest applicable cat	egory)				
1)	Provincially sign	ificant	10	00		
2)	Significant in Sit			50		
3)	Significant in Sit			10		
4)	X Not significant			0		
Source of	information:					
	Passerine, Shore	ebird or Ra	ptor Stopover S	core (maximur	n 100 points)	0
			28			

Northern Ontario Wetland Evaluation, Data and Scoring Rec	ord	February 2012
4.2.6 UNGULATE HABITAT		
<u>EVALUATION</u>		
Score $(1) + (2) + $ one of (3) to (6)		
	Score	
(1) X Ungulate summer cover	15 points	
(2) Mineral licks	50	
Moose aquatic feeding area Class 1	0	
(4) X Moose aquatic feeding area Class 2 (5) Moose aquatic feeding area Class 3	10 20	
(5) Moose aquatic feeding area Class 3 (6) Moose aquatic feeding area Class 4	35	
(0)Noose aquatic recuing area class 4	33	
(Score is cumulative for a maximum possible score of 100)		
	re (maximum 100 points)	25
4.2.6 FISH HABITAT		
4.2.6. Snowning and Nursamy Habitat		
4.2.6. Spawning and Nursery Habitat		
Table 5. Area Factors for Low Marsh, High Marsh, and Swai	np Communities.	
No. of ha of Fish Habitat	Area Factor	
< 0.5 ha	0.1	
0.5- 4.9	0.2	
5.0- 9.9	0.4	
10.0- 14.9 15.0 -19.9	0.6 0.8	
20.0+ ha	1.0	
20.01 114	1.0	
Step 1:		
Fish habitat is not present within the wetland (Score =	= 0)	
W Fillian and the second	2)	
X Fish habitat is present within the wetland (Go to Step	2)	
Step 2: Choose only one option		
Encose only one option		
1) Significance of the spawning and nursery habit	at within the wetland is know	wn
(Go to Step 3)		
2) X Significance of the spawning and nursery habit	at within the wetland is not	
known (Go through Steps 4, 5, 6 and 7)		

No	orthern Onta	ario Wetland Evaluation		Febru	ary 2012					
Step	3:	Select the highest appropriate category below at	tach documentation:							
1)		Significant in Site Region	100 points							
2)		Significant in Site District	50							
3)		Locally Significant Habitat (5.0+ ha)	25							
4)		Locally Significant Habitat (<5.0 ha)	15							
	Score for Spawning and Nursery Habitat (maximum score 100 points)									
Step	<u>4:</u> Pro	oceed to Steps 4 to 7 <u>only</u> if Step 3 was <u>not</u> answ	vered.							
(Low	(Low Marsh: marsh area from the existing water line out to the outer boundary of the wetland)									
2		marsh not present (Continue to Step 5) marsh present (Score as follows)								

Scoring for Presence of Key Vegetation Groups

Scoring is based on the one most clearly dominant plant species of the dominant form in each Low Marsh vegetation community. Check the appropriate Vegetation Group (see Appendix 16) for each Low Marsh community. Sum the areas of the communities assigned to each Vegetation Group and multiply by the appropriate size factor from Table 5.

Vegetation	Vegetation	Present	Total	Area	Score	Final
Group Number	Group Name	as a	Area	Factor		Score
		Dominant	(ha)			(area
		Form		(see		factor
		(check)		Table 5)		x score)
1	Tallgrass				6 pts	0.0
2	Shortgrass-Sedge				11	0.0
3	Cattail-Bulrush-Burreed				5	0.0
4	Arrowhead-Pickerelweed				5	0.0
5	Duckweed				2	0.0
6	Smartweed-Waterwillow				6	0.0
7	Waterlily-Lotus				11	0.0
8	Waterweed-Watercress				9	0.0
9	Ribbongrass				10	0.0
10	Coontail-Naiad-Watermilfoil				13	0.0
11	Narrowleaf Pondweed				5	0.0
12	Broadleaf Pondweed				8	0.0
	Total Score (max	imum 75 point	s)			0.0

1	V	orthern	Ont	tario	W/P	tland	1 Eva	hrati	۸r
1	N	OHIDEHI	CHI	ano	VVC	панс	i izva	шаш	. , ,

Step 5: (**High Marsh**: area from the water line to the inland boundary of marsh wetland type. This is essentially what is commonly referred to as a wet meadow, in that there is insufficient standing water to provide fisheries habitat except during flood or high water conditions.)

High marsh not present (Continue to Step 6)

X High marsh present (Score as follows)

Scoring for Presence of Key Vegetation Groups

Scoring is based on the one most clearly dominant plant species of the dominant form in each High 1Marsh vegetation community. Check the appropriate Vegetation Group for each High Marsh community. Sum the areas of the communities assigned to each Vegetation Group and multiply by the appropriate size factor from Table 5.

Vegetation	Vegetation	Present	Total	Area	Score	Final
Group Number	Group Name	as a	Area	Factor		Score
		Dominant	(ha)	(see		(area
		Form		Table 5)		factor
		(check)				x score)
1	Tallgrass				6 pts	0.0
2	Shortgrass-Sedge	X	10.84	0.6	11	6.6
3	Cattail-Bulrush-Burreed				5	0.0
4	Arrowhead-Pickerelweed				5	0.0
_	Total Score (ma	ximum 25 po	oints)			6.6

Step 6: (**Swamp**: Swamp communities containing fish habitat, either seasonally or permanently. Determine the total area of seasonally flooded swamps and permanently flooded swamps containing fish habitat.)

X Swamp containing fish habitat not present (Continue to Step 7)
Swamp containing fish habitat present (Score as follows)

Swamp containing fish Habitat	Present (check)	Total area (ha)	Area Factor (see Table 5)		TOTAL SCORE (factor x score)
Seasonally flooded				10	0.0
Permanently flooded				10	0.0
SCO	RE (maximu	m 20 points))		0.0

Northern Ontario Wetland Evaluation	February 2012
Step 7: Calculation of final score	
Score for Spawning and Nursery Habitat (Low Marsh) (maximum 75)	= 0.0
Score for Spawning and Nursery Habitat (High Marsh) (maximum 25)	= 6.6
Score for Swamp Containing Fish Habitat (maximum 20)	= 0.0
	imum score 100 points) = 6.6
4.2.6.2 Migration and Staging Habitat	• /
Step 1:	
1) Staging or Migration Habitat is not present in the wetland ((Score = 0)
2) Staging or Migration Habitat is present in the wetland significant significant states and significant significant states are significant significant states.	ificance of the habitat is known (Go
to Step 2) 3) X Staging or Migration Habitat is present in the wetland significant (Go to Step 3)	ificance of the habitat is not known
NOTE: Only <u>one</u> of Step 2 <u>or</u> Step 3 is to be scored.	
Step 2: Select the highest appropriate category below, attach docum	
1) Significant in Site Region	Score 25 points
2) Significant in Site District	15
3) Locally Significant	10
Fish staging and/or migration habitat present,but not as above	5
Score for Fish Migration and Staging Habitat (ma	eximum score 25 points)
Step 3: Select the highest appropriate category below based on pre (does not have to be dominant). Note name of river for 2) and 3).	sence of the designated site type
Wetland is riverine at rivermouth or lacustrine at rivermouth	Score h 25 points
2) Wetland is riverine, within 0.75 km of rivermouth	15
Wetland is lacustrine, within 0.75 km of rivermouth	10
Fish staging and/or migration habitat present, but not as above	5
Score for Staging and Migration Habitat (ma	aximum score 25 points) 25
	<u>-</u>
22	

Northern Ontario Wetland Evaluation

February 2012

4.3 ECOSYSTEM AGE

(Fractional Area = area of wetland type/total area of wetland)

	Area			Scoring
Bog		X	25 =	0.0
Fen, treed to open on deep soils		•		
floating mats or marl		X	20 =	0.0
Fen, on limestone rock		X	5 =	0.0
Swamp	0.87	X	3 =	2.6
Marsh	0.13	X	0 =	0.0
		Sub Total:		2.6

Fractional

Ecosystem Age Score (maximum 25 points)

2.6

4.4 GREAT LAKES COASTAL WETLANDS

Score for **coastal** (see text for definition) wetlands only

Choose one only

 wetland < 10 ha</td>
 = 0 points

 wetland 10- 50 ha
 = 25

 wetland 51 -lOO ha
 = 50

 wetland > 100 ha
 = 75

Great Lakes Coastal Wetlands Score (maximum 75 points)

Northern Ontario Wetland Evaluation, Data and Sco	oring Reco	ord	February 2012
5.0 EXTRA INFORMATION			
5.1 PURPLE LOOSESTRIFE			
X Absent/Not seen			
Present Present	(a)	One location in wetland Two to many locations	<u> </u>
	(b)	Abundance code (1 < 20 plants (2 20-99 plants (3 100-999 plants (4 >1000 plants	
5.2 SEASONALLY FLOODED AREAS			
Indicate length of seasonal flooding			
Check one or more			
Ephemeral Temporal Seasonal Semi-permanent No seasonal flooding		(less than 2 weeks) (2 weeks to 1 month) (1 to 3 months) (>3 months)	<u>X</u>
5.3 SPECIES OF SPECIAL SIGNIFICANCE			
5.3.1 Osprey			
Present and nesting (attach map showing nest site) Known to have nested in last 5 yr Feeding area for osprey Not as above		<u>X</u>	
5.3.2 Common Loon			
Nesting in wetland (attach map showing nest site) Feeding at edge of wetland Observed or heard on lake or river adjoining the wetland Not as above		X	
	34		

Northern Ontario Wetland Evaluation, Data and Scoring Record	February 2012
THE PROPERTY OF THE PROPERTY O	A FIRM A A TWO N
INVESTIGATORS	AFFILIATION
David Stephenson	Natural Resource Solutions Inc.
Charlotte Moore	Natural Resource Solutions Inc.
Jessica Grealey	Natural Resource Solutions Inc.
Katharina Walton	Natural Resource Solutions Inc.
Megan Pope	Natural Resource Solutions Inc.
Tara Brenton	Natural Resource Solutions Inc.
DATES WETLAND VISITED	
June 21 and 22, 201	1
DATE THIS EVALUATION COMPLETED:	February 22, 2012
ESTIMATED TIME DEVOTED TO COMPLETING THE FIELD	SURVEY IN "PERSON HOURS"
50 hours	
WEATHER CONDITIONS	
WEITHER CONDITIONS	
i) at time of field work June 21 morning: 13°C, 70-90% cloud c	over, wind – Beaufort scale 0-2
June 21 evening: 15°C, 5-15% cloud cover, wind – Beaufort scal	
June 22: 10-24°C, 10-100% cloud cover, wind – Beaufort	
,	
ii) summer conditions in general spring: wet, cool; summer: h	not, dry
	_
OTHER POTENTIALLY USEFUL INFORMATION:	
Surveys completed by Natural Resource Solutions Inc.:	
vegetation, breeding birds, nocturnal birds, anuran call surveys	
CHECKLIST OF PLANT AND ANIMAL SPECIES RECORDED IN	THE WETLAND:
Attach a list of all flora and fauna observed in the wetland.	
*Indicate if voucher specimens or photos have been obtained, where lo	cated, etc.
35	

Northern Ontario Wetlan	nd Evaluation		February 2012
	WETLAND EVALUATION	SCORING RECORD	
WETLAND NAME	Abiti	bi-Martin's Meadow-Empire We	tland Complex
	1.0 BIOLOGICAL O	COMPONENT	
1.1 <u>PRODUCTIVITY</u>			
1.1.1 Growing Degree-I1.1.2 Wetland Type1.1.3 Site Type	Days/Soils		11 9 2
		Total for Productivity	22
1.2 <u>BIODIVERSITY</u>			
 1.2.1 Number of Wetlar 1.2.2 Vegetation Comm 1.2.3 Diversity of Surro 1.2.4 Proximinty to Oth 1.2.5 Interspersion 1.2.6 Open Water Type 	unities (maxixmum 45) unding Habitat (maximum 7)		13 13 7 8 24 8
Sub Total for Bio 1.3 <u>SIZE</u> (Biological C		Total for Biodiversity	73 37
TOTAL FOR BIOLOGIC	CAL COMPONENT (not to exce	eed 250)	132

Northern Ontario Welland Evaluation	February 2012
2.0 SOCIAL COMPONENT	
2.1 ECONOMICALLY VALUABLE PRODUCTS	
2.1.1 Wood Products 2.1.2 Lowbush Cranberry 2.1.3 Wild Rice 2.1.4 Commercial Fish 2.1.6 Furbearers	14 0 10 12 12
Total for Economically Valuable Products	48
2.2 RECREATIONAL ACTIVITIES (maximum 80)	16
2.3 LANDSCAPE AESTHETICS	
2.3.1 Distinctness 2.3.2 Absence of Human Disturbance	<u>0</u> 4
Total for Landscape Aesthetics	4
2.4 EDUCATION AND PUBLIC AWARENESS	
2.4.1 Educational Uses 2.4.2 Facilities and Programs 2.4.3 Research and Studies (maximum 12)	0 0 0
Total for Education and Public Awareness	0
2.5 PROXIMITY TO AREAS OF HUMAN SETTLEMENT	16
2.6 OWNERSH1P Subtotal for Social Component 2.7 SIZE (Social Component)	19
2.8 ABORIGINAL AND CULTURAL VALUES (maximum 30)	0
TOTAL FOR SOCIAL COMPONENT (not to exceed 250)	107

Northern Ontario Wetland Evaluation, Score Summary	Februa	ary 2012
3.0 HYDROLOGICAL COMPONENT		
3.1 <u>FLOOD ATTENUATION</u>		90
3.2 <u>GROUNDWATER RECHARGE</u>		
3.2.1 Site Type 3.2.2 Soils	17 7	
Total for Groundwater Recharge		24
3.3 <u>WATER QUALITY IMPROVEMENT</u>		
3.3.1 Watershed Improvement Factor3.3.2 Adjacent and Watershed Land Use3.3.3 Vegetation Form	30 10 8	
Total for Water Quality Improvement		48
3.4 <u>CARBON SINK</u>		9
3.5 SHORELINE EROSION CONTROL		8
3.6 GROUNDWATER DISCHARGE		26
TOTAL FOR HYDROLOGICAL COMPONENT (not to exceed 250)		205

Northern Ontario Wetland Evaluation, Score Summary	February 2012
4.0 SPECIAL FEATURES	
4.1 <u>RARITY</u>	
4.1.1 Wetlands	40
 4.1.2 Species 4.1.2.1 Endangered or Threatened Species Breeding 4.1.2.2 Traditional Use by Endangered or Threatened Species 4.1.2.3 Provincially Significant Animals 4.1.2.4 Provincially Significant Plants 4.1.2.5 Regionally Significant Species 4.1.2.6 Locally Significant Species 4.1.2.7 Species of Special Status 	0 0 0 0 50 0
Total for Species Rarity	50
4.2 <u>SIGNIFICANT FEATURES OR HABITAT</u>	
 4.2.1 Colonial Waterbirds 4.2.2 Winter Cover for Wildlife 4.2.3 Waterfowl Staging and Moulting 4.2.4 Waterfowl Breeding 4.2.5 Migratory Passerine, Shorebird or Raptor Stopover 4.2.6 Ungulate Habitat 4.2.7 Fish Habitat 	0 0 0 10 0 25 32
Total for Significant Features and	Habitat <u>67</u>
4.3 ECOSYSTEM AGE	3
4.4 <u>GREAT LAKES COASTAL WETLANDS</u>	0
TOTAL FOR SPECIAL FEATURES (maximum 250	159

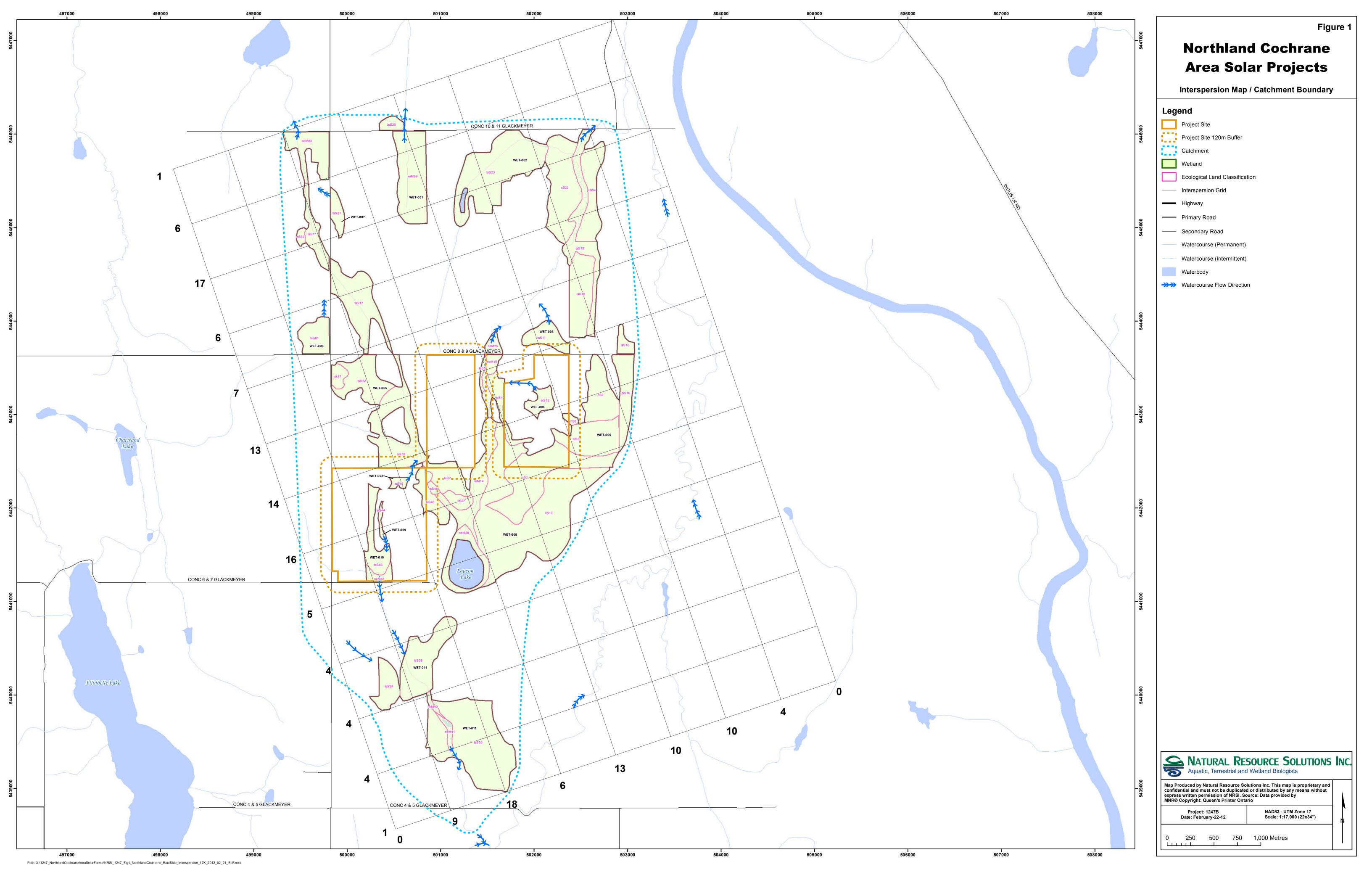
Nort	hern Ontario Wetland Evaluation, Score Summa	ury	February 2012
	SUMMARY OF EV	ALUATION RESULT	
Wetland	Abitibi-Martin's Mead	low-Empire Wetland Complex	
TOTAL FO	OR 1.0 BIOLOGICAL COMPONENT		132
TOTAL FO	OR 2.0 SOCIAL COMPONENT		107
TOTAL FO	DR 3.0 HYDROLOGICAL COMPONENT		205
TOTAL FO	DR 4.0 SPECIAL FEATURES COMPONENT		159
		WETLAND TOTAL	603
INVESTIG	<u>SATORS</u>		
	David Stephenson		
	Charlotte Moore		
	Jessica Grealey		
	Katharina Walton		
	Megan Pope		
AFFILIAT	Tara Brenton		
AFFILIAT	Natural Resource Solutions Inc.		
DATE	February 22, 2012		
DITTE	1 coldary 22, 2012		

Species Observed		Vegetation survey	Amphibian survey	Breeding bird survey	Nocturnal bird survey
Amphibians		, ,			
Mink frog	Rana septentrionalis	X			
Spring peeper	Pseudacris crucifer crucifer		Х		
Wood frog	Rana sylvatica	(Repo	ted by I	latch)	
Birds					
Alder flycatcher	Empidonax alnorum	Х		Χ	
American crow	Corvus brachyrhynchos	X		Χ	
American goldfinch	Carduelis tristis	X		Χ	
American kestrel	Falco sparverius	Х			
American redstart	Setophaga ruticilla			Χ	
American robin	Turdus migratorius	Х	Χ	Х	Х
Black and white warbler	Mniotilta varia	X		Х	
Black-capped chickadee	Poecile atricapillus	Х		Х	
Black-throated green warbler	Dendroica virens	Х		Х	
Black-throated blue warbler	Denrioca caerulenscens	Х		Х	
Blue jay	Cyanocitta cristata			Х	
Chestnut-sided warbler	Dendrioca pensylvanica			Х	
Common loon	Gavia immer	X		Х	
Common yellowthroat	Geothlypis trichas	Х		Х	
Eastern phoebe	Sayornis phoebe	Х		Χ	
Gray catbird	Dumetella carolinensis			Χ	
Hermit thrush	Catharus guttatus		Х	Х	Х
Mourning warbler	Oporornis philadelphia			Х	
Northern cardinal	Cardinalis cardinalis			Х	
Nothern harrier	Circus cyaneus	X			
Ovenbird	Seiurus aurocapillus			Х	
Red-eyed vireo	Vireo olivaceus	X		Х	
Red-winged blackbird	Agelaius phoeniceus	X		Х	
Ring-billed gull	Larus delawarensis	X			
Sandhill crane	Grus canadensis	X	Х	Х	Х
Savannah sparrow	Passerculus sandwichensis			Х	
Scarlet tanager	Piranga olivacea			Х	
Sharp-shinned hawk	Accipiter striatus	Х			
Song sparrow	Melospiza melodia			Х	
Tennesee warbler	Vermivora peregrina			Х	
Tree swallow	Tachycineta bicolor	Х			
Veery	Catharus fuscescens	X	Х	Х	Х
White-breasted nuthatch	Sitta carolinensis	Х			
White-throated sparrow	Zonotrichia albicollis	X	Х	Х	Х
Yellow rumped warbler	Dendroica coronata			Х	
Yellow warbler	Dendroica petechia	Х		Х	
	·				

Species Observed		Vegetation survey	Amphibian survey	Breeding bird survey	Nocturnal bird survey
Butterflies					
Canadian tiger swallowtail	Papilio canadensis	Х			
Common ringlet	Coenonympha tullia	X			
Juvenal's duskywing	Erynnis juvenalis	X			
Northern crescent	Phyciodes pascoensis	X			
White admiral	Limenitis arthemis arthemis	X			
Wild indigo duskywing	Erynnis Baptisiae	Х			
Dragonflies and Darners					
Ebony jewelwing	Calopteryx maculata	Х			
Mammals					
Beaver	Castor canadensis	X		-	}
Groundhog	Marmota monax	X		-	
Moose	Alces alces	X		Х	
Red fox	Vulpes vulpes	^		X	Х
	Tamiasciurus hudsonicus	Х		^	^
Red squirrel		X		Х	
White-tailed deer	Odocoileus virginianus	^		^	
Vegetation					
Alder-leaved buckthorn	Rhamnus alnifolia	X			
Aquatic sedge	Carex aquatilsis	X			
Awl-fruited sedge	Carex stipata	Х			
Balsam fir	Abies balsamea	Х			
Balsam poplar	Populus balsamifera ssp. balsamifera	X			
Bebb's willow	Salix bebbiana	Х			
Bird's-foot trefoil	Lotus corniculatus	X			
Black spruce	Picea mariana	Х			
Black willow	Salix nigra	Х			
Blue bells	Campanula rotundifolia	X			
Blue flag iris	Iris versicolor	Х			
Bluebead-lily	Clintonia borealis	X			
Bottlebrush sedge	Carex hystericina	X			
Bracken fern	Pteridium aquilinum var. latiusculum	X			
Bristly black currant	Ribes lacustre	Х			
Bull thistle	Cirsium vulgare	Х			
Bunchberry	Cornus canadensis	Х			
Bush honeysuckle	Diervilla Ionicera	Х			
Canada blue-joint	Calamagrostis canadensis	Х			
Canada mayflower	Maianthemum canadense	Х			
Canada soapberry	Shepherdia canadensis	Х			
Choke cherry	Prunus virginiana ssp. virginiana	Х			
Club moss sp.	Lycopodiaceae sp.	Х			
Common cattail	Typha latifolia	Х			
Common dandelion	Taraxacum officinale	Х			
Common hairgrass	Deschampsia flexuosa	Х			
Cow parsnip	Heracleum maximum	Х		1	
Cow vetch	Vicia cracca	Х			
Curly dock	Rumex crispus	Х			

ecies Observed		Vegetation survey	Amphibian survey	Breeding bird survey	Nocturnal
Dark-green bulrush	Scirpus atrovirens	X			
Dwarf raspberry	Rubus pubescens	Х			
Early meadowrue	Thalictrum dioicum	Х			
European moutain-ash	Sorbus aucuparia	Х			
Field horsetail	Equisetum arvense	Х			
Fireweed	Chamerion angustifolium spp. angustifolium	Х			
Fowl meadow grass	Glyceria striata	X			
Fox sedge	Carex vulpinoidea	Х			
Fragrant bedstraw	Galium triflorum	Х			
Grasses	Poa spp.	Х			
Greater duckweed	Spirodela polyrhiza	Х			
Hairy Solomon's seal	Polygonatum biflorum	Х			
High bush cranberry	Viburnum trilobum	Х			
Kentucky bluegrass	Poa saltuensis ssp. languida	Х			
Labrador-tea	Ledum groenlandicum	Х			
Lady fern	Athyrium filix-femina	Х			
Lettuce sp.	Lactuca sp.	Х			
Long-leaved aster	Symphyotrichum robynsianum	Х			
Low bush blueberry	Vaccinium angustifolium	Х			
Marsh cinquefoil	Comarum palustre	Х			
Marsh St. John's-wort	Triadenum virginicum	Х			
Marsh-marigold	Caltha palustris	Х			
Moss sp.		Х			
New England aster	Symphyotrichum novae-angliae	X			t
Nodding trillium	Trillium cernuum	Х			
Northern beech fern	Phegopteris connectilis	X			t
Ostrich fern	Matteuccia struthiopteris var. pensylvanica	X			t
Pale jewelweed	Impatiens pallida	X			t
Prickly rose	Rosa acicularis ssp. sayi	X			t
Red currant	Ribes rubrum	X			H
Red maple	Acer rubrum	X			
Red raspberry	Rubus idaeus ssp. idaeus	X			H
Red-berried elder	Sambucus racemosa ssp. pubens	X			
Red-osier dogwood	Cornus stolonifera	X			
Reed canary grass	Phalaris arundinacea	X			H
Rough-leaved goldenrod	Solidago patula	X			
Sarsaparilla	Aralia elata	X			┢
Sedge sp.	Carex sp.	X			
Serviceberry	Amelanchier humilis	X			
Showy mountain ash	Sorbus decora	X			_
Small-fruited Bulrush	Scirpus microcarpus	X			_
Smooth scouring-rush	Equisetum laevigatum	X			₩
Speckled alder	Alnus incana spp. rugosa	X			\vdash
Spinulose wood fern	Dryopteris carthusiana	X			\vdash
Spotted touch-me-not	Impatiens capensis	X	1		\vdash
Star-flower	Trientalis borealis ssp. borealis	X			⊬
Stinging nettle	Urtica dioica	X			₩
		X			
Swamp fly honeysuckle Tall buttercup	Lonicera oblongifolia Ranunculus acris	X	}		\vdash

Species Observed		Vegetation survey	Amphibian survey	Breeding bird survey	Nocturnal bird survey
Tall meadow-rue	Thalictrum pubescens	X			
Tamarack	Larix laricina	Х			
Trembling aspen	Populus tremuloides	Х			
Tufted loosestrife	Lysimachia thyrsiflora	Х			
Tufted vetch	Vicia cracca	Х			
White birch	Betula papyrifera	Х			
White spruce	Picea glauca	Х			
Wild carrot	Daucus carota	Х			
Wild mint	Mentha arvensis ssp. borealis	Х			
Wild strawberry	Fragaria virginiana	Х			
Willow species	Salix species	Х			
Wood horsetail	Equisetum sylvaticum	Х			
Woodland strawberry	Fragaria vesca ssp. americana	Х			
Yellow lady's slipper	Cypridedium calceolus	Х			





9	NATURAL	RESOURCE	S OLUTIONS	INC
5	Aquatic, Terrestri	ial and Wetland Bio	logists	

Project: Cachvane Project No. 1247 UTM: Observer: Date: June 21/1 Station Name: Empire Str 1 Visit #: NRS1 # (Start time: 2131 TMR MA % Cloud cover: | Air Temp: Wind speed: Water Water Temp: NIA AIU:Hq 15.00 12 Precipitation Description: None Remarks: Sedge meadow that is associated in Emall stream. No standing water in stream & t direction Ho.

Nothing Observed

50m 100m

CA	LL LEVEL CODES	Beaufor	rt Wind S	cale
1	Calls can be counted; not simultaneous	0 Calm	0-2	Smoke rises vertically
2	Some simultaneous calls, distinguishable	1 Light air	3-5	Smoke drifts, but wind vanes do not
3	Calls not distinguishable individually overlapping	2 Slight breeze	6-11	Wind felt on face, leaves rustle
	er as: Call code (# of individuals) 1 (2)	3 Gentle breeze	12 – 19	Leaves & small twigs in constant motion; light flags extended
		4 Mod. breeze	20 – 30	Wind raises dust and loose paper; small branches move
		5 Fresh breeze	31 – 39	Small trees in leaf begin to sway
		6 Strong breeze	40 - 50	Large branches in motion; inconvenience felt when walking against wind



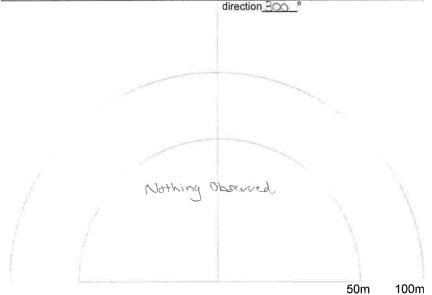
Project: Co chyo UTM:			Project No\6	
Observer:	Station Name:		Date:J	/ Keny
TMB MP	Visit#:)	Start time:	216
Wind speed:	% Cloud cover:	Air Temp:	Water	Water
12	20%	120	Temp: ^{U(A}	pH:V/
Precipitation Desc	ription:			
Remarks:				
		direction (0	

Nothing Observed
50m 100m

CA	LL LEVEL CODES	Beaufor	t Wind So	cale
1	Calls can be counted; not simultaneous	0 Calm	0-2	Smoke rises vertically
2	Some simultaneous calls; distinguishable	1 Light air	3-5	Smoke drifts, but wind vanes do not
3	Calls not distinguishable individually overlapping	2 Slight breeze	6 – 11	Wind felt on face, leaves rustle
	er as: Call code (# of individuals)	3 Gentle breeze	12 – 19	Leaves & small twigs in constant motion; light flags extended
c g	1 (2)	4 Mod breeze	20 – 30	Wind raises dust and loose paper; small branches move
		5 Fresh breeze	31 – 39	Small trees in leaf begin to sway
		6 Strong breeze	40 - 50	Large branches in motion; inconvenience felt when walking against wind



Project No. 1247 Project: Cochrane UTM: Date: June 21/11 Observer: Station Name: Empire Stn 3 Start time: 2207 Visit #: NRSI Visi+#1 TMB, MA % Cloud cover: Air Temp: Water Wind speed: Water Temp: NIK PH: NW 1200 Precipitation Description: Remarks: raed conony grass mondas march No Standing water



CA	LL LEVEL CODES	Beaufort Wind Scale		
1	Calls can be counted; not simultaneous	0 Calm	0-2	Smoke rises vertically
2	Some sīmultaneous calīs; distinguishable	1 Light air	3-5	Smoke drifts, but wind vanes do not
3	Calls not distinguishable individually overlapping	2 Slight breeze	6 – 11	Wind felt on face, leaves rustle
	er as: Call code (# of individuals) 1 (2)	3 Gentle breeze	12 – 19	Leaves & small twigs in constant motion; light flags extended
		4 Mod breeze	20 – 30	Wind raises dust and loose paper; small branches move
		5 Fresh breeze	31 – 39	Small trees in leaf begin to sway
		6 Strong breeze	40 - 50	Large branches in motion; inconvenience felt when walking against wind



Project No. 1247 Project: Cochrane UTM: Station Name: Empire Str 4 Date: June 21/11 Observer: Visit #: WEST VISIT #1 Start time: 215-4 TMB, MP Water Water % Cloud cover: Air Temp: Wind speed: Temp: №/A pH:\V≀A 1200 50/6 Precipitation Description: Now Remarks: Sedge neadow that runs adjacoust to to field and alder thicket. No standing water direction 317°

Nothing Observed

50m 100m

CA	LL LEVEL CODES	Beaufor	t Wind So	cale
1	Calls can be counted; not simultaneous	0 Calm	0-2	Smoke rises vertically
2	Some simultaneous calls; distinguishable	1 Light air	3-5	Smoke drifts, but wind vanes do not
3	Calls not distinguishable individually overlapping	2 Slight breeze	6 – 11	Wind felt on face, leaves rustle
	er as: Call code (# of individuals) 1 (2)	3 Gentle breeze	12 – 19	Leaves & small twigs in constant motion; light flags extended
o.g.	(2)	4 Mod. breeze	20 – 30	Wind raises dust and loose paper; small branches move
		5 Fresh breeze	31 – 39	Small trees in leaf begin to sway
		6 Strong breeze	40 - 50	Large branches in motion; inconvenience felt when walking against wind